





#### **Table of Contents | FY23 RDT&E Project Portfolio**

Branch Area	Project #	Project	Status	Slide #
	7820	Maritime Unmanned System Technology (MUST)		5
Aviation	7691	Beyond Visual Line of Sight (BVLOS) Technology for Coast Guard (CG) Unmanned Aircraft System (UAS) Operations (Legislative Requirement)		6
Aviation	1029 (2023-7)	Investigate Effects of Wind Farms on Search and Rescue (SAR)		7
	9992A	Aviation Branch Support		8
	5602	Modernizing Law Enforcement Encounter Background Checks at Sea		9
	8119	High Frequency (HF) Radar		10
C5I	7815	Advanced Maritime Counter-Unmanned Aircraft System (C-UAS) Technologies		11
(Command, Control, Communications,	8504	Mission-Specific Long-Range Communication Analysis		12
Computers, Cyber, & Intelligence)	1009	Maritime Environmental Response Common Operating Picture		13
	1007	Handheld Device Applications to Support Post-Storm Damage Assessments		14
	9991A	Command, Control, Communications, Computers, Cyber, & Intelligence (C5I) Branch Support		15
	1008	Survival Modeling, Reporting, and Statistics		16
	4135	Ballast Water Management (BWM) Research and Development (Great Lakes Restoration Initiative funding)		17
	4204	Behavior of Diluted Bitumen (Dilbit) in Fresh Water (Great Lakes Restoration Initiative funding)		18
50.44	4711	Advancing UAS and AUV Capabilities to Characterize Water Column and Surface Oil in Ice Environments (Oil Spill Liability Trust Fund funding)		19
<b>E&amp;W</b> (Environment &	1020	Private Aids to Navigation Verification Improvements		20
Waterways)	4710	Nearshore and Inland Evaluation of the Estimated Recovery System Potential (ERSP) Calculator (Oil Spill Liability Trust Fund funding)		21
	1011	Emerging Pollution Response Technology Evaluation		22
	1033 (2022-19)	Hazardous Substance Pollution Response Technology Analysis		23
	1205	Mass Rescue Life Saving Appliance (MRLSA)		24





#### **Table of Contents | FY23 RDT&E Project Portfolio**

Branch Area	Project #	Project	Status	Slide #
E&W	2703	Next Generation Aids to Navigation Buoys & Alternative Moorings		25
(Environment & Waterways)	1032 (2023-18)	Evaluate Visibility of Colors for CG Approved Lifesaving Equipment in Marine Conditions		26
Continued	Continued 9993A Environment & Waterways (E&W) Branch Support			27
	1012	Internet Protocol (IP) Video Compression across CG Communication Networks		28
	8704	Operational Mobile Technology Architecture		29
	1006	Geospatial Cloud Analytics Integration with CG1V for IUU Fishing Detection		30
ITNET	8705	High Latitude Underway Connectivity		31
(IT & Networks)a	8107	Extended Reality (XR) Capabilities for Coast Guard Mission Support		32
	8703	Evaluation and Testing of VHF Data Exchange System (VDES) Impacts on the Automatic Identification System (AIS)		33
	1027 (2023-3)	Next Generation Distress Communication Capability for Alaska and the Arctic		34
	9998A	IT & Networks (ITNET) Branch Support		35
	7937	Incorporating Sensor Performance in SAROPS		36
	7402	Applications of Robotic Process Automation		37
	9204	Condition-Based Maintenance (CBM) for Coast Guard Asset Product Lines		38
MSA	1021	Verify International Maritime Organization (IMO) Polar Code Survival Time Requirement		39
(Modeling, Simulation, & Analysis)	8206	Cognitive Training for High-Risk Operators		40
	1031 (2023-13)	Persistent Simulation for the CG Workforce		41
	1003	Artificial Intelligence/Machine Learning (AI/ML) for Computer Imagery and Sensor Data		42
	9997A	Modeling, Simulation, & Analysis (MSA) Branch Support		43





#### **Table of Contents | FY23 RDT&E Project Portfolio**

Branch Area	Project #	Project	Status	Slide #
	1202	Enhanced Rotary Wing Night Vision Goggle (NVG) Searches		44
	5922	Counter Unmanned Underwater Vehicle (C-UUV) Technology		45
	62103	Polar Regions Technology Evaluation 2021 - 2022		46
	5507	Bromine-Free Water Purification System (Legislative Requirement)		47
Surface	1024	Improve Liftboat Stability Standards		48
Surface	<mark>1028 (2023-5)</mark>	Cutter-Based Unmanned Systems (UxS) Integration Analysis		49
	1002	Engine Combustion Enhancement Technology		50
	<mark>1030 (2023-12)</mark>	Remote Diagnostic and Monitoring Systems for Technical Support Engineering		51
	1026	Polar Regions Technology Evaluation 2023-2025		52
	9994A	Surface Branch Support		53
STIC (Science & Technology	99953	Science & Technology Innovation Center (CG-STIC) Tasks (U.S. Department of Homeland Security Science and Technology Directorate funding)		54
Innovation Center)	9995A	Science & Technology Innovation Center (STIC) Branch Support		55





#### **Maritime Unmanned System Technology (MUST)**

#### Mission Need: Persistent maritime domain awareness using AUSVs.

- Assess potential employment options using Autonomous Underwater and Surface Vehicles (AUSV) to support U.S. Coast Guard (CG) mission areas. Using modeling and simulation techniques, assess AUSV Concept of Operations, including:
  - Effectiveness of single and multiple AUSVs; and
  - Effectiveness of AUSV and unmanned aerial system teaming.
- Inform field testing using modeling analysis results.



Sponsor: DHS S&T BIM,	Stakeholder(s): CG-721, CG-MLE, CGCYBER,
CG-26	FORCECOM

G-26 FORCECON

RDC Research Lead: CG-926 Domain Lead:

Mr. Ross Vassallo Mr. Scott Craig

Anticipated Outcome/
Transition:

Objectives

Recommendations on Tech Availability & Applicability Recommendations for Tactics, Techniques & Procedures



	Project Start: 1 Oct 19		
ones	In House or Contracted Modeling KDP	23 Sep 20 <b>√</b>	/
lesto	Vehicle Operations and Control Training	20 Jun 21 ✓	/
Project Timeline / Key Milestones	Contract for Modeling Effort Established	14 Sep 21 ✓	′
/ Ke	Model Scope and Application Software Established	Aug 22	
eline	MUST: Modeling Progress Status (Brief)	Aug 22	*
_im_	MUST: Model Simulation Results (Brief)	Jul 23	*
ect	Support for DHS MUST Operational Testing Completed	Sep 23	
Proj	Maritime Unmanned System Technology (Report)	Nov 23	*
	Project Completion: Nov 23		



#### **Beyond Visual Line of Sight (BVLOS) Technology for Coast Guard (CG) Unmanned Aircraft System (UAS) Operations**

Mission Need: BVLOS operations for CG UAS.

- Leverage U.S. Southern Command (SOUTHCOM), Joint Inter Agency Task Force-South (JIATF-S), and Navy Research Laboratory (NRL) efforts to explore Medium Range UAS (MR-UAS) Vertical Takeoff and Landing (VTOL) operations from a CG Cutter (CGC).
- Integrate Detect and Avoid (DAA) technologies for conducting BVLOS operations [sUAS 1st].
- Conduct land and vessel-based evaluations using DAA technology [sUAS 1st]
- Conduct a VTOL BVLOS Limited User Evaluation from a CGC.
- Inform due regard parameters for CG BVLOS UAS operations.
- Establish a BVLOS Certificate of Authorization for Coast Guard operations.
- Conduct a land-based Medium Range-UAS Search and Rescue (SAR) demonstration, followed by a Limited User Evaluation (LUE) onboard a CGC.

## Notes

- Legislative requirement.
- Establish Memoranda of Understanding and Cooperative Research and Development Agreements as necessary with industry partners.
- Leverage efforts of the U.S. Southern Command (SOUTHCOM), Federal Aviation Administration, National Oceanic and Atmospheric Administration, Office of Naval Research (ONR), Joint Interagency Task Force South (JIATF-S), U.S. Navy 4th Fleet and other government agencies.

Sponsor: CG-711	Stakeholder(s): CG-751, CG-931, SOUTHCOM,
	JIATF-S, NRL, CGCYBER, ONR

**RDC Research Lead:** 

Mr. Stephen Dunn

CG-926 Domain Lead:

Mr. Scott Craig

**Transition:** 

Anticipated Outcome/ Recommendations for Acquisition Milestone Support Recommendations for Standards/Regulations/Policy



	Project Start: 13 Mar 19		
Key Milestones	MR-UAS VTOL Operations from a CGC (Brief)	9 Nov 20 ✓	*
	BVLOS Technologies Integrated into Small UAS (sUAS) and MR-UAS Complete	Dec 22	
Σ >	Detect and Avoid Technologies Integration (Brief)	Jan 23	*
	Combined Land-Based BVLOS sUAS & MR-UAS SAR Demonstration Complete	May 23	
Timeline /	Vessel-based sUAS BVLOS Limited User Evaluation D-7 Complete	Jul 23	
Tim	Land and Vessel-Based BVLOS Demonstrations (Brief)	Oct 23	*
Project <sup>-</sup>	Vessel-Based BVLOS MR-UAS VTOL Limited User Evaluation Complete	Apr 24	
	Beyond Visual Line of Sight UAS Operations (Report)	Oct 24	*
	Project Completion: Oct 24		





Feb 23

May 23

Aug 23

Dec 23

Mar 24

Apr 24

Jun 24

Jul 24

Dec 24

# Investigate Effects of Wind Farms on Search and Rescue (SAR)

#### Mission Need: Research the impacts of wind farms on CG SAR.

- Literature review to determine current state of wind farms.
- Workshop with sponsor and stakeholders to identify SAR impacts of wind farms and mitigation strategies.
- Real-time wind and current measurements to account for changes due to wind turbines on wind farms.
- Sensor performance analysis to research how mitigation strategies will affect the CG's ability to find search objects near the wind farms.
- Field tests to determine the impact to search object detection using prioritized sensors at the Block Island, RI wind farm.



## Notes

- Partnership with the National Oceanographic and Atmospheric Administration Integrated Ocean Observing System.
- Partnership with the Bureau of Energy Management.
- International partners (United Kingdom, Denmark, Norway, Dutch, Sweden).
- Possible collaboration with State Maritime Academies.

Sponsor: CG-SAR	Stakeholder(s): NAVCEN, CG-NAV, CG-MER, CG-711/731/751/761, LANT, D1, FORCECOM
RDC Research Lead: Ms. Shelly Wyman	CG-926 Domain Lead: Ms. Karin Messenger

**Anticipated Outcome/** Recommendations for Tactics, Techniques & Procedures **Transition:** 



Project Completion: Dec 24



#### **Aviation Branch Support**

#### Mission Need: Maintain competency/knowledge; provide rapid response; and external liaison.

- Maintain U.S. Coast Guard (CG) Research and Development Center (RDC) competency and technical knowledge in understanding present and future aviation and test and evaluation technology/systems including: manned and Unmanned Aircraft Systems (UAS), mission analysis, wide area surveillance, search and rescue, and persistent/strategic Maritime Domain Awareness (MDA).
- Maintain Branch infrastructure to support CG RDC portfolio objectives.
- Support Aviation Strategic Project Portfolio Alignment and CG DCO/DCMS Research Priorities.
- Provide expert input to CG stakeholders regarding aviation technologies.
- Foster continued relationships with CG sponsors/stakeholders and external U.S. Department of Defense labs, U.S. Department of Homeland Security (DHS)
   Science and Technology Directorate (S&T), and other government agency/academic partners.
- Provide service academy, Historically Black College or University, and Minority serving Institution students internship opportunities.
- Nexus for research and development unmanned efforts.
- Participating in CG Unmanned Systems Integrated Product Team (IPT).
- Participating in Medium Range UAS IPT and Small UAS Work Group.
- Partnered with Air Force Research Laboratory Agility Prime Electric Vertical Takeoff And Landing aircraft work.
- Partnered with SOUTHCOM research efforts.

**Sponsor:** CG-926 **Stakeholder(s):** CG-41, CG-711, CG-721, CG-931,

CG-SAR, ALC, DHS S&T

RDC Research Lead: CG-926 Domain Lead:

Mr. Sean Lester Mr. Scott Craig

**Anticipated Outcome/** Various

**Transition:** 

Objectives



**Project Start:** Ongoing

Partner with SOUTHCOM for BVLOS UxS Demonstration

Apr 23

Joint Capability Technology Demonstration Wide-Area Autonomous Maritime Target Detect and Classification Technology Demonstration Support

Sep 23

FY23 Support

Sep 23

**Project Completion: Ongoing** 





**Project Timeline / Key Milestones** 

#### Mission Need: Real-time, relevant information to the boarding team.

- Improve the current process for Law Enforcement personnel to enable faster and more accurate results delivered on-scene directly to the Boarding Officer by building and deploying a prototype in the field to be evaluated by Boarding Officers and Intelligence Coordination Center (ICC) Coastwatch experts.
- Ensure alignment of efforts for modernization and compatibility with the new mobile MISLE application called ENFORCE.
- Enable a modernized, "plug-in" process for the background check functionality within the new ENFORCE mobile application.



## Notes

- Partner with the National Urban Security Technology Laboratory, U.S. **Department of Homeland Security Criminal Investigation and Network** Analysis Center of Excellence, Transportation Security Administration, and U.S. Customs and Border Protection to explore technologies being used.
- Partner with CG-MLE Biometric project team to leverage parallel technologies for a one-solution-fits-all goal.

**Sponsor:** CG-MLE

**Stakeholder(s):** CG-26/25/721/761, ICC, CG-MSR, C5ISC, LANT, PAC, CGIS, CGCYBER, FORCECOM

**RDC Research Lead:** Ms. Lauren Eberly

Ms. Holly Wendelin

CG-926 Domain Lead:

**Anticipated Outcome/** 

Recommendations for Tactics, Techniques & Procedures Recommendations for Tech Availability & Applicability

Milestones Key **Project Timeline** 

Project Start: 1 Oct 20 Market Research Complete 28 May 21 ✓ **Modernizing Law Enforcement Background Checks at** 8 Jul 21 √ ★ Sea (Brief) Selected COA 7 Oct 21 ✓ Purchase Biometric/Document Scanner Devices 30 Jun 22 ✓ **User Evaluation Testing Completed** Jul 22 **Modernizing Law Enforcement Encounter Background** 

**Transition:** 

Checks at Sea (Report)


**Project Completion: Nov 22** 

Nov 22

#### High Frequency (HF) Radar

#### Mission Need: Enhance Maritime Domain Awareness (MDA) in the U.S. Exclusive Economic Zone (EEZ).

- Assess High Frequency Surface Wave Radar (HFSWR) tracking and communications capabilities of existing systems with government and commercial partners.
- Evaluate HFSWR applicability to U.S. Coast Guard (CG) missions through a technology demonstration with partner organizations at an established site.
- Investigate the data fusion analysis framework for possible CG integration and transition with the Maritime Intelligence Fusion Centers (MIFC).
- Identify the locations with greatest utility and return on investment for potential fielding of HFSWR to enhance MDA within the EEZ.



Notes

Partnership opportunities include the National Oceanic and Atmospheric Administration, Naval Postgraduate School, the U.S. Department of Homeland Security (DHS) Science and Technology Directorate (S&T) -Borders, Immigration and Maritime (BIM), Naval Research Laboratory (NRL), U.S. Southern Command (SOUTHCOM), Joint Interagency Task Force-South (JIATF-S), and the Commander, USN 4th Fleet Science Advisor.

Sponsor: CG-761

Stakeholder(s): MIFC, CG-26/68/741/933, C5ISC, LANT, PAC, DHS S&T BIM, SOUTHCOM, JIATF-S

**RDC Research Lead:** 

Mr. Sekaran Jambukesan

**CG-926 Domain Lead:** 

Ms. Holly Wendelin

**Anticipated Outcome/** Recommendations on Tech Availability & Applicability **Transition:** 

	Project Start: 1 Oct 20	
tones	Completed HFSWR Capabilities Research	17 Mar 21 ✓
Milest	NRL Completed HF Data Collection, Analysis, and Report	3 Aug 21 √
Project Timeline / Key Milestones	High Frequency Radar Capabilities for MDA (Brief)	12 Oct 21 ✓ 3
neline	Technology Demonstration	Aug 22
t Tin	Applicability to CG Missions Identified	Oct 22
roje	High Frequency Surface Wave Radar for CG Operations (Report & Brief)	Jan 23


Project Completion: Jan 23

Notes

# Advanced Maritime Counter-Unmanned Aircraft System (C-UAS) Technologies

Mission Need: Operationally effective C-UAS force protection capability.

- Assess new developments in kinetic C-UAS solutions in the open market and with other government agencies as technologies mature.
- Automate object detection and classification based on Electro-Optical/Infrared camera data by collaborating with optics companies to incorporate additional sensor modalities to aid UAS detection and target discrimination.
- Explore applicability of data fusion algorithms and machine learning to combine multiple data types into single threat track to reduce operator workload, uncertainty, and response time.
- Provide technical guidance on system employment for various mission sets based on legal authority and tactics, techniques, and procedures.



**Project Start:** 

Project Timeline / Key Milestones

Please e-mail <u>RDC-Info@uscg.mil</u> for information concerning the Milestones and Deliverable Schedule.

Follow-on for RDC Project 7812 "Maritime Counter Unmanned Aircraft Systems."

**Sponsor:** CG-MSR

**Stakeholder(s):** CG-711, CG-721, CG-751, LANT-3, PAC, D1, NSWC Dahlgren, AFRL, ONR, CGCYBER

**RDC Research Lead:** 

C-UAS Research Team C-UAS Research Team

Anticipated Outcome/
Transition:

Provide Sponsor/Product Line Tested Prototype
Recommendations for Acquisition Milestone Support

CG-926 Domain Lead:

**Project Completion:** 



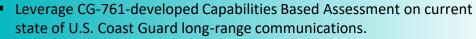


## Notes

#### Mission-Specific Long-Range Communication Analysis

Mission Need: Long-range communication options ranked for each mission set and environment.

- Determine an optimized list of long range communications (LRC) options for each U.S. Coast Guard (CG) mission in each area of operation, met with available or near term available equipment. This will be accomplished by:
  - Developing a Beyond Line of Sight (BLOS) Cutter Survey and conducting focus group and site surveys in all districts for Fast Response Cutters (FRC) and larger assets.
  - Identifying baseline, new, and emerging long-range communications options to include technologies such as:
    - Low, medium, and High Frequency (HF).
    - Satellite communications (SATCOMMS).
    - 3G/4G/5G Automatic Link Establishment (ALE).
  - Developing a comprehensive matrix assessing the results of surveys and site visits by mission and geographic area.



- Share findings with Southern Command (SOUTHCOM) and Joint Interagency Task Force-South (JIATF-S) facilities and long range communications capabilities and other potential U.S. Department of Defense research laboratories solutions as needed.
- Share findings with Naval Postgraduate School to identify long range communications collaboration opportunities.

**Sponsor:** CG-761 **Stakeholder(s):** CG-68/751/791, C5ISC, CGCYBER, JIATF-S, SOUTH/FORCE/COMMCOM, LANT, PAC

RDC Research Lead: CG-926 Domain Lead: Mr. Mark Wiggins Ms. Holly Wendelin

**Anticipated Outcome/** Recommendations for Tactics, Techniques & Procedures **Transition:** 



ones	Project Start: 1 Oct 20	
	Complete Long Range Communications Requirements Analysis	1 Jun 21 √
iles	Complete Cutter BLOS COMMS Survey Requirements	31 Jan 22 √
Timeline / Key Milestones	Mission-Specific Long-Range Communications Analysis (Brief)	15 Mar 22 ✓ ★
e / k	Complete Cutter COMMS Focus Groups Survey	Oct 22
nelin	Complete Cutter COMMS Site Visits	Feb 23
	Complete Long-Range Communications Matrix	Apr 23
Project	Mission-Specific Long-Range Communications Analysis (Report)	Aug 23 ★
	Project Completion: Aug 23	





#### **Maritime Environmental Response Common Operating Picture**

#### Mission Need: Consolidate disparate data to modernize marine environmental response.

- Leverage existing systems such as the National Oceanic and Atmospheric Administration's Environmental Response Management Application (ERMA) to create a central hubs of resources to improve response planning and operations.
- Work with the sponsor office and CGA to build a subsystem to ERMA to incorporate maritime environmental response actions and data layers.
- Connect maritime environmental response data from existing systems to the CG network to enable data fusion and overlay development.
- Collaborate with the ERMA program to create the Maritime Environmental Response (MER) Common Operating Picture (COP) to leverage existing system capabilities and create data overlays, such as chart based depictions of environmentally sensitive areas and legal or doctrinal constraints that could impact the response effort.

This effort will also explore the iPAC system from the U.S. Fish and Wildlife services.

Sponsor: CG-MER Stakeholder(s): CG-5R, CG-67, CG-68, CG-741,

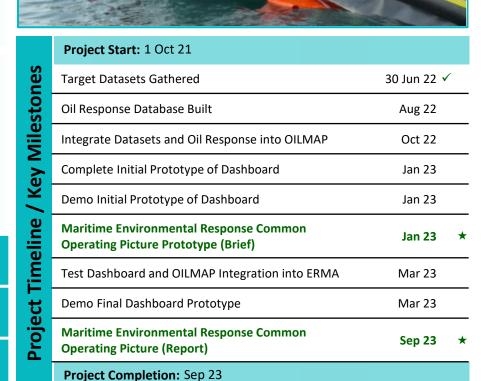
C5ISC, CGCYBER, CGA

RDC Research Lead: CG-926 Domain Lead: Mr. Benjamin Berman Ms. Holly Wendelin

**Anticipated Outcome/** Provide Sponsor/Product Line Tested Prototype **Transition:** 







Acquisition Directorate
Research & Development Center

Indicates RDC Product \*

# Notes

#### Handheld Device Applications to Support Post-Storm Damage **Assessments**

#### Mission Need: Accurate and timely field imagery and data from response teams.

- Identify an efficient electronic means for field teams to quickly and accurately communicate data such as vessel damage assessments, Shoreline Cleanup Assessment and Technique forms, facility assessment forms for the Marine Transportation System Recovery Unit, Aids To Navigation verification, and other needed data.
- This effort will:
  - Assess existing mobile applications such as DAART, MAGE, TAK, and Microsoft 365 mobile functionality.
  - Create a Damage Assessment Go-Kit for mobile field teams to use and evaluate after a major storm.
  - Determine the feasibility of connecting data and developing custom views in a common operating picture (COP) such as Coast Guard 1 View (CG1V), FirstNet dispatch console, and the Naval Research Laboratory's PROTEUS global Maritime Domain Awareness (MDA) system.
- Explore the U.S. Army Space and Missile Defense Command's Domestic Operations Awareness and Assessment Response Tool (DAART), the National Geospatial-Intelligence Agency's (NGA) Mobile Awareness GEOINT Environment (MAGE), and the Team Awareness Kit (TAK) as potential government of-the-shelf (GOTS) solutions.
- Consider partnerships with the National Oceanic and Atmospheric Administration (NOAA), Federal Emergency Management Agency (FEMA), and Natick Soldier Systems Center TAK lab.

Sponsor: CG-OEM Stakeholder(s): CG-761/741/5R/67/68, CG-FAC, CG-MER, CG-NAV, C5ISC, CGCYBER

**RDC Research Lead:** Mr. Robert Taylor Ms. Holly Wendelin

**CG-926 Domain Lead:** 

Anticipated Outcome/ Provide Sponsor/Product Line Tested Prototype **Transition:** 



	Project Start: 1 Oct 21		
ones	Complete Market Research	Jul 22	
Timeline / Key Milestones	Complete Assessment of Government off-the-shelf (GOTS) Mobile Solutions	Oct 22	
/ Key	Assessment of Handheld Device GOTS Applications to Support Post-Storm Damage Assessments (Brief)	Nov 22	*
eline	Complete Damage Assessment Go-Kit	May 23	
	Complete Common Operating Picture Exploration	Sep 23	
Project	Handheld Device Applications to Support Post-Storm Damage Assessments (Technical Note)	Nov 23	*





**Project Completion: Nov 23** 

Notes

#### Mission Need: Maintain competency/knowledge; provide rapid response; and external liaison.

- Maintain U.S. Coast Guard (CG) Research and Development Center (RDC) competency and technical knowledge in understanding present and future C5I systems, including: radio frequency communications, electronic navigation systems, software defined radios, cyber security systems, spectrum management, and sensors.
- Maintain Branch infrastructure to support RDC portfolio objectives.
- Support C5I Strategic Project Portfolio Alignment, CG Cyber Strategic Outlook initiatives, and CG DCO/DCMS Research Priorities.
- Provide expert input to CG stakeholders regarding C5I technologies.
- Foster continued relationships with CG sponsors/stakeholders and external U.S. Department of Defense (DOD) labs, U.S. Department of Homeland Security (DHS) Science and Technology Directorate (S&T), and other government agency/academic partners.
- Provide service academy, Historically Black College or University, and Minority Serving Institution students internship opportunities.
- Develop a "Sector of the Future" lab setup to assess how technology can transform Sector-level operational decision making and communications.
- Continue to provide Extended Reality subject matter expertise and technical support for HoloLens2 devices in support of RDC ITNET Branch.
- Support Polar Communications testing for RDC and DOD Labs collaborative projects.
- Participate with C5I organizations such as the Radio Technical Commission for Maritime Services (RTCM) and Institute of Navigation.

Sponsor: CG-926 **Stakeholder(s):** CG-2, CG-6, CG-7, CG-933, C5ISC, CGCYBER, DHS S&T


**RDC Research Lead: CG-926 Domain Lead:** Ms. Amy Cutting Ms. Holly Wendelin

**Anticipated Outcome/** Various

**Transition:** 





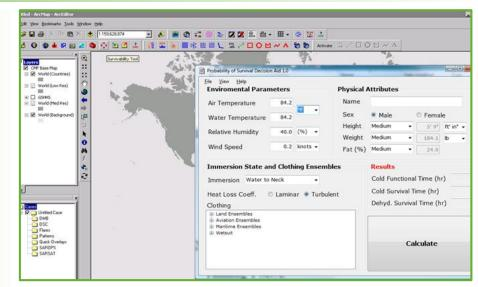


	Project Start: Ongoing	
lestones	Support USCGC HEALY Cruise	Aug 23
/ Key Mi	"Sector of the Future" Lab Setup	Sep 23
Project Timeline / Key Milestones	Extended Reality Project Support	May 24
Project 1	Active Membership in RTCM	Sep 24
	Project Completion: Ongoing	

#### Survival Modeling, Reporting, and Statistics

#### Mission Need: Improve SAROPS utility by incorporating better survival modeling and statistics.

- Improve Search and Rescue survival decision tools by incorporating methods that better account for survival time in warmer water (15°C (59°F)) and incorporating survival factors beyond heat production and heat loss.
- Develop a dynamic database to validate model(s) against statistics, and permit model fine-tuning as the database grows.
- Provide the Search and Rescue program an easily-integrated survival module that allows two-way compatibility with existing Search and Rescue Optimal Planning System (SAROPS) processes.



## Notes

Objectives

- Carries forward U.S. Coast Guard (CG) Research and Development Center survival-related work with U.S. Department of Defense labs (John Hopkins University/Applied Physics Lab).
- Explore partnerships with National Labs and University Centers including the U.S. Naval Experimental Diving Unit (NEDU), U.S. Army Research Institute of Environmental Medicine (USARIEM), and U.S. Navy Clothing and Textile Research Facility.

<b>Sponsor:</b> CG-SAR	Stakeholder(s): CG-5R, CG-761, C5ISC, FORCECOM
RDC Research Lead: Ms. Monica Cisternelli	CG-926 Domain Lead: Ms. Karin Messenger

Anticipated Outcome/
Transition:

Recommendations for Tactics, Techniques & Procedures Recommendations for Standards/Regulations/Policy

	Project Start: 1 Nov 17	
es	Investigated Requirements and Applications	30 Apr 18 ✓
ton	Investigated State of Survival Models	6 Jul 19 ✓
est	Conducted Facilitated Workshop	28 Aug 19 ✓
Ξ	Completed Survival Statistics Brief	16 Dec 19 ✓
Key	Completed Key Decision Point to Progress to Model Implementation	2 Sep 20 ✓
		( )
0)	Enhanced USCG Survival Model & Implementation (Brief)	30 Nov 20 ✓ ★
line /	Complete Clothing Studies	30 Nov 20 ✓ ★ 18 Mar 22 ✓
neline ,		
Timeline / Key Milestones	Complete Clothing Studies	18 Mar 22 ✓
_	Complete Clothing Studies  Complete Pilot NEDU Immersion Tests	18 Mar 22 ✓ 24 Jun 22 ✓
Project Timeline	Complete Clothing Studies  Complete Pilot NEDU Immersion Tests  Complete NEDU Immersion Tests	18 Mar 22 ✓ 24 Jun 22 ✓ Aug 22



Project Completion: Dec 22

#### Ballast Water Management (BWM) Research and Development

#### Mission Need: Reduce Nonindigenous Invasive Species (NIS) transport risks in U.S. waters by vessel.

- Determine the most practical BWM practices for Laker operators to reduce the risks of transporting NIS from one region of the Great Lakes (GL) to another when they are introduced from the outside by oceangoing ships.
- Research and develop robust, science-based technical Quality Assurance (QA) protocols to validate sub-Independent Lab (IL) QA/Quality Control shipboard test programs that support BWM System (BWMS) Type Approval (TA).
- Provide a tested Ballast Water Discharge Standard (BWDS) compliance tool to the field.
- Provide robust, science-based, shipboard-test technical protocols to validate IL test programs.
- Assess CG's Ballast Water Management Regulatory Program.



- FY18-FY20 Great Lakes Restoration Initiative funding (DW-070-95926401-0), (DW-070-20000108-0), (DW-70-95953301-0).
- Collaboration with Naval Research Laboratory.
- Collaboration with Smithsonian Environmental Research Center.
- Collaboration with the U.S. Department of Transportation Maritime Administration, Canadian Department of Fisheries & Oceans, and Transport Canada.

**Sponsor:** CG-OES, EPA Great Lakes Nat'l Program Office

**Stakeholder(s):** Marine Safety Center, CG-CVC, CG Inspectors

RDC Research Lead: Ms. Gail Roderick CG-926 Domain Lead:

Ms. Karin Messenger

**Anticipated Outcome/** Recommendations for Standards/Regulations/Policy **Transition:** 





# Project Timeline / Key Milestones


Project Start: 1 Oct 17		
Delivered 3 Prior Year Products	FY17-21 ✓	*
Assessing BWM and Invasions in the Great Lakes: Recommendation of Site Selection and Draft Protocol for Nonindigenous Species Sentinel Sites (Report)	17 Mar 22 ✓	*
Assessing BWM and Invasions in Great Lakes: Site Selection and Draft Protocol for Shipboard Plankton Sampling at BW Sentinel Sites (Report)	31 Mar 22 ✓	*
Functional Char. for BWDS Compliance Tools (Report)	Sep 22	*
Eval. of Commercially Available BWDS Compliance Technologies (Report)	Oct 22	*
Results of Year 1 BW Sampling and Sentinel Site Survey in the GL (Report)	Nov 22	*
Tech Guidance for Use, Maint. & Trng. of BWDS Compliance Tools (Report)	Dec 22	*
Audit Protocols for .Shipboard Tests by IL (Report)	Jan 23	*
Validation of Audit Protocols for Ship Tests by IL (Report)	Jan 23	*
Project Completion: Jan 23		



#### Behavior of Diluted Bitumen (Dilbit) in Fresh Water

Mission Need: Enhanced decision-making for response to dilbit spills in the fresh water environment.

- Provide the U.S. Coast Guard (CG) Federal On-Scene Coordinators with decision-making guidance as they relate to the fate and transport of dilbit in the freshwater environment.
- Study the behavior (density and weathering) and response tools of dilbit spills in the freshwater environment.



# Notes

- Supported by Great Lakes (GL) Restoration Initiative funding.
- Leverage RDC Project 4705 "Oil Sands Products Spill Response."
- Collaborate with the International Institute for Sustainable Development's Experimental Lakes Area and U.S. Department of Energy labs.

Snonsor:	CG-MER, D9
Sponson.	CG-IVIER, DS

Stakeholder(s): EPA GL Nat'l Program Office/

**RDC Research Lead:** 

Ms. Karin Messenger

Benedette Adewale, PhD

**Anticipated Outcome/** 

**Transition:** 

Pollution Response Office, LANT-54, NOAA, FORCECOM **CG-926 Domain Lead:** 

Recommendations for Tactics, Techniques & Procedures





**Key Milestones** 

**Project Timeline** 

Complete

Literature Review Complete

Water Environment (Report)

Dilbit Test Plan Complete

Dilbit Oil Analysis Complete

Project Completion: Mar 23

the Fresh Water Environment (Report)

Literature Review – Diluted Bitumen in the Fresh

CRREL Dilbit Weathering Cold Weather Test Complete

CRREL Dilbit Weathering Warm Weather Test Complete

CRREL Dilbit Weathering Ice-free Cold Weather Test

Guidance Document - Behavior of Diluted Bitumen in

12 Feb 21 ✓

23 Jun 21 √ ★

30 Sep 21 ✓

30 Nov 21 ✓

Jul 22

Oct 22

Jan 23

Mar 23

#### **Advancing UAS and AUV Capabilities to Characterize Water** Column and Surface Oil in Ice Environments

Mission Need: Technologies to detect and characterize oil spills in ice environments.

- Coordinate and conduct multi-agency lab and field tests to gain better understanding of aerial and underwater sensor capability in characterizing oil on the surface or in the water column in ice conditions.
- Determine remote vehicle telemetry capability to transfer sensor data to on-scene responders or Incident Command as actionable information.



## Notes

#### Oil Spill Liability Trust Fund funding.

Partnerships with the Cold Regions Research and Engineering Laboratory (CRREL), Woods Hole Oceanographic Institute (WHOI), U.S. Department of Homeland Security (DHS) Science and Technology Directorate (S&T) Office of University Programs (OUP), National Oceanic and Atmospheric Administration's (NOAA) Office of Response and Restoration (OR&R), Bureau of Safety and Environmental Enforcement, and U.S. Environmental Protection Agency.

<b>Sponsor:</b>	CG-MFR
Jponson.	CO-IVILI

Stakeholder(s): CG OR&R, WHOI, MBAR

#### **RDC Research Lead:**

Mr. Alexander Balsley, P.E.

#### CG-926 Domain Le

Ms. Karin Messenge

**Anticipated Outcome/ Transition:** 

Provide Sponsor/Product Recommendations on Tec

G-5RI, D1, D9, D17, ADAC, NOAA BI, DHS S&T OUP, CG-7 UxS
e <b>ad:</b> er
Line Tested Prototype h Availability & Applicability

Project Timeline / Key Milestones Interagency Reimbursable Work Agreement with NOAA 3 Jun 20 ✓ Complete Phase 1: Unmanned Aircraft System (UAS)/Autonomous 23 Apr 21 ✓ Underwater Vehicle (AUV) Tests at CRREL Complete **UAS and AUV Characterization of Oil in Ice; Laboratory** 6 Jul 21 √ ★ **Results And Way Ahead (Brief)** UAS Characterization of Oil in Ice: Volumes I and II 7 Feb 22 ✓ ★ (Report) Field Exercise Planning Complete 18 May 22 ✓ Phase 2: UAS/AUV Systems Shore-Based Field Tests 3 Jun 22 ✓ Phase 2: UAS/AUV Systems Vessel-Based Field Tests Aug 22 Data Schema for Data Export Complete Oct 22 **UAS/AUV Systems Field Exercise Integration (Report)** Mar 23





Project Completion: Mar 23

#### **Private Aids to Navigation Verification Improvements**

#### Mission Need: Modernize the Auxiliary reporting system for PATON verification.

- Automate and standardize data collection for Private Aids to Navigation (PATON).
- Research how each District performs and records PATON verification.
- Evaluate and develop potential solutions to increase efficiency and effectiveness.
- Standardize how the U.S. Coast Guard (CG) documents PATON verification.
- Transition results to the Office of Navigation (CG-NAV) for implementing a service-wide PATON verification tool.



Project Start: 1 Oct 21

Project Completion: Apr 23

## Notes

- RDC Auxiliary Unit to coordinate national participation for project execution.
- Leverage existing, Auxiliary-developed PATON verification tools and processes.
- Capitalize on Auxiliarist information technology capability for mobileapplication development.
- Partner with National Oceanic and Atmospheric Administration and United States Army Corps of Engineers.

Sponsor: CG-NAV	<b>Stakeholder(s):</b> CG Auxiliary, Districts, NAVCEN, CG-68
RDC Research Lead: Mr. James Spilsbury	CG-926 Domain Lead: Ms. Karin Messenger

**Anticipated Outcome/** Provide Sponsor/Product Line Tested Prototype **Transition:** 



	110,000 000 10 000 ==	
	Complete Market Research	30 Nov 21 ✓
	Complete Defining Functional Characteristics	7 Dec 21 ✓
	Key Decision Point #1 - Decision on PATON Tool	7 Dec 21 ✓
•	Private Aids to Navigation Improvements Project Status (Brief)	2 Feb 22 ✓ ★
	Complete Prototype Design	Aug 22
	Key Decision Point #2 - CG Approval of Design	Sep 22
	Complete Testing of Prototype	Dec 22
•	Private Aids to Navigation Verification Improvements (Report)	Apr 23 ★

21 Jun 17 ✓

20 Sep 17 ✓ ★

14 Nov 19 ✓ ★

29 Jun 20 ✓ ★

4 Jun 21 ✓

Aug 22

Dec 22

Dec 23

May 24

# Objectives

## Notes

#### Nearshore and Inland Evaluation of the Estimated Recovery System Potential (ERSP) Calculator

Mission Need: ERSP calculator to include response systems for nearshore/inland operating environment.

- Determine if an enhanced version of the existing offshore ERSP calculator provides improved efficiency for planning and response to oil spills.
- Develop an inland ERSP calculator prototype tool.
- Validate ERSP calculator functionality and usefulness through an independent evaluation by a group of National Academies of Sciences, Engineering, and Medicine reviewers.



Feasibility of Extending the ERSP Calculator for Nearshore

Inland ERSP Preliminary Factors, Requirements and

**Inland ERSP Operational Environment Calculator** 

Initial Development of Inland ERSP Calculator Complete

National Academy of Sciences (NAS) Review Complete

NAS Response Review of Inland ERSP (White Paper)

Inland Evaluation of the ERSP Calculator

(Prototype & User Guide)

Project Completion: May 24

NAS Recommended ERSP Calculator Updates Complete

# Project Timeline / Key Milestones

Project Start: 1 Oct 16

Feasibility Workshop Completed

and Inland Waterways (Report)

Conceptual Model (Report)

(Design Document)

•	Oil Spill	Liability	Trust	Fund	funding	

- Partnership with Bureau of Safety and Environmental Enforcement (BSEE).
- Transition partnership with Great Lakes National Center of Expertise.

Sponsor: CG-MER	Stakeholder(s): BSEE, AREAs
-----------------	-----------------------------

RDC Research Lead: CG-926 Domain Lead: Mr. Alexander Balsley, P.E. Ms. Karin Messenger

**Anticipated Outcome/** Provide Sponsor/Product Line Tested Prototype **Transition:** 





#### **Emerging Pollution Response Technology Evaluation**

#### Mission Need: Understand the capability of emerging mechanical pollution-response technology.

- Conduct market research to identify new and emerging pollution response technologies.
- Conduct independent evaluation of select technologies using the U.S.
   Coast Guard's (CG) Oil Spill Response Technology Evaluation Process.
- Collaborate with other Federal agencies (Bureau of Safety and Environmental Enforcement (BSEE), Environmental Protection Agency, etc.) to conduct in-water testing of the most promising technologies.
- Provide feedback to equipment providers for consideration in advancing their technologies to enhance the nation's pollution response capability.
- Provide a knowledge product for Federal On-Scene Coordinator (FOSC) awareness of new technologies.



### Notes

#### Oil Spill Liability Trust Fund funding.

- Partnership with BSEE.
- Possible use of Cooperative Research and Development Agreements.
- Opportunity to partner with Interagency Coordinating Committee for Oil Pollution Research (ICCOPR) members, Federal Laboratory Consortium members, and academic institutions involved in this area of research.
- Possible collaboration with Blue Technology Center of Expertise (BTCOE) for technology market research.

Sponsor: CG-MER	<b>Stakeholder(s):</b> ICCOPR, CG-721, District Response Advisory Teams, FOSCs, National Strike Force
RDC Research Lead: Mr. Alexander Balsley, P.E.	CG-926 Domain Lead: Ms. Karin Messenger

**Anticipated Outcome/** Recommendations on Tech Availability & Applicability **Transition:** 

# Project Timeline / Key Milestones

	Project Start: 1 Oct 21		
	Request for Information (RFI) Issued for Sorbents	5 Jan 22 ✓	/
	In-house Technology Evaluation Conducted	17 May 22 ✓	/
	Emerging Pollution Response Technology (Sorbents), Preliminary Evaluation Results/Way Forward (Brief)	Jul 22	*
	Ohmsett Testing of Sorbents Complete	Oct 22	
	Request for Information (RFI) Issued for Mech Recovery	Jan 23	
•	Emerging Pollution Response Technology (Sorbents), Evaluation Findings (Report)	Jun 23	*
	Emerging Pollution Response Technology (Mechanical Recovery/Containment), Preliminary Evaluation Results/Way Forward (Brief)	Aug 23	*
	Ohmsett Testing of Mech Recovery Complete	Nov 23	
•	Emerging Pollution Response Technology (Mechanical Recovery/Containment), Evaluation Findings (Report)	Jun 24	*

Project Completion: Jun 24

## Hazardous Substance Pollution Response Technology Analysis

Mission Need: Improve response readiness to hazardous substance pollution release incidents.

- Address hazardous substance pollution risk knowledge gaps in Area Contingency Plans.
- Identify and analyze existing hazardous substance response technologies, capabilities, and resources.
- Provide reference guidance for area contingency planners.
- Enhance Captain of the Port (COTP) and Federal On Scene Coordinators (FOSC) response capabilities.
- Support inclusion of hazardous substance release response resources in facility and vessel response plans.



### Notes

- Coordinate with area contingency planners to connect project focus with specific field needs.
- Engage with the U.S. Environmental Protection Agency (EPA) emergency response program, CG National Strike Force Coordination Center (NSFCC), firefighters and other local hazardous-materials responders to leverage existing hazardous substance pollution response expertise.

Sponsor: CG-MER	Stakeholder(s): CG-ENG-5, EPA, NSFCC, FORCECOM
RDC Research Lead: Benedette Adewale, PhD	CG-926 Domain Lead: Ms. Karin Messenger

**Anticipated Outcome/** Recommendations for Tactics, Techniques & Procedures **Transition**:

Project Timeline / Key Milestones

Project Start: Oct 22		
Complete Literature Review	Apr 23	
Complete COTP/FOSC/Other Agency Information Gathering	Apr 23	
Hazardous Materials Incident Literature Review and Identification of Hazardous Materials Locations (Report)	Sep 23	*
Complete Request for Information Review/Research of Available Technology among Other Agencies and First Responders	Apr 24	
Technologies for Hazardous Substance Incident Response Market Research (Report)	Jun 24	*





Project Completion: Jun 24

#### Mass Rescue Lifesaving Appliance (MRLSA)

#### Mission Need: Lightweight, easy to use, temporary, mass rescue survivor platform.

- Find, promote, or develop the technology to manufacture an extremely compact, lightweight, rescue intervention device to safely keep 100+ persons out of the water for up to 24 hours.
- Transition the developmental result to the Office of Search and Rescue and capability stakeholders for implementation as a mass rescue tool.



# Notes

- Partnership with Air Force Research Laboratory.
- U.S. Department of Homeland Security (DHS) Science & Technology (S&T) funded Broad Agency Announcement for prototype development.
- Investigate National Aeronautics and Space Administration or other government agency partnership.

Sponsor: CG-SAR	Stakeholder(s): DHS S&T, CG-711, CG-731, CG-751
RDC Research Lead: Ms. Monica Cisternelli	CG-926 Domain Lead: Ms. Karin Messenger

Anticipated Outcome/
Transition:

Provide Sponsor/Product Line Tested Prototype Recommendations for Standards/Regulations/Policy



Project Start: 1 Oct 19		
Request for Information/Technology Assessment Complete	1 Mar 20 ✓	
MRLSA: Market Research Summary (Report)	13 May 20 ✓	*
Industry Day Webinar Complete	25 May 21 ✓	
DHS Issues BAA	21 June 21 ✓	
Interim Brief Complete	28 Sep 21 ✓	
MRLSA: Phase 1 Consensus Results (Brief)	30 Mar 22 ✓	*
DHS Contract Award	Sep 22	
Prototype Development Complete	Feb 24	
MRLSA Phase 1 Testing and Key Decision Point (Brief)	Jun 24	*
Phase 2 Testing	Jul 24	
Mass Rescue Lifesaving Appliance (Report)	Sep 24	*
Project Completion: Sep 24		

## Next Generation Aids to Navigation Buoys & Alternative Moorings

Mission Need: Modernize U.S. Coast Guard (CG) Aids to Navigation (ATON) buoys and moorings.

- Determine the world-wide state of non-ferrous, Next Generation (Next Gen) aids to navigation (ATON) buoys.
- In conjunction with CG managers, field trial the most-promising prospects for replacing steel buoys.
- Provide CG managers technical, cost, and operational benefits (if any) to modernize buoy inventory.
- Conduct follow-up investigation of an alternative buoy-mooring system to determine CG applicability.
- Analyze buoy inventory to identify logistical and operational inefficiencies.
- Develop science-based, analytical tool to aid CG managers with future inventory decisions.
- Field trial and evaluate promising inland river buoy alternatives.
- Evaluate the radar signatures of legacy and Next Gen buoy designs.
- Evaluate mooring analysis software replacement options.
- Notes
- Coordinate with CG-NAV and the Data Center Optimization Initiative to involve to involve International Association of Marine Aids to Navigation and Lighthouse Authorities as partners.
- Collaborate with Naval Sea Systems Command on buoy radar cross section and detection ranges analysis.
- Coordinate with CG-68 on the transition of MOORSEL replacement.

Sponsor: SILC-WOPL	<b>Stakeholder(s):</b> CG-NAV, Districts (dpw), CG-68
RDC Research Lead: Mr. James Spilsbury	CG-926 Domain Lead: Ms. Karin Messenger

Anticipated Outcome/ Recommendations for Acquisition Milestone Support Transition: Recommendations for Product Line Tech Insertion



S	
Milestones	
esto	
Ĕ	-
_	-
Key	-
	-
Timeline	-
Tim	-
roject 1	-
je	-
o c	

CG Research & Development Center

UNCLAS//Internet Release is Authorized

Project Start: 1 Oct 19		
Complete World Wide Market Study of Buoys	31 Mar 20 ✓	,
Next Gen ATON Buoys: Market Study Report (Report)	17 Sep 20 √	<b>*</b>
Draft Test Plan for Buoys and Moorings Complete	20 Oct 20 ✓	,
Next Gen ATON Buoys - Field Test Update (Brief)	12 Aug 21 √	<b>*</b>
ATON Buoy Inventory Analysis Tool Development (Brief)	15 Jun 22 √	<b>*</b>
Inland River Buoy Field Testing Status (Brief)	Nov 22	*
Field Test for Buoys and Moorings Complete	Oct 22	
Mooring Analysis Software and Radar Reflector Update (Brief)	Feb 23	*
New Buoy and Moorings Field Trial Summary (Report)	Jul 23	*
ATON Buoy Optimization Tool (Tool & User Guide)	Dec 23	*
Mooring Analysis Software and Radar Reflector Summary (Report)	Sep 24	*
Project Completion: Sep 24		



# **Evaluate Visibility of Colors for CG Approved Lifesaving Equipment in Marine Conditions**

#### Mission Need: Optimal lifesaving equipment detectability.

- Conduct literature review of High Visibility Safety Apparel (HSVA) and lifesaving equipment visibility/probability of detection research.
- Carry out industry/professional society review of standards for HSVA and Search and Rescue (SAR) equipment colors and/or color schemes.
- Perform domestic and international governmental review of approved/required colors in SAR scenarios.
- Define optimal visual detectability and conspicuity color characteristics in marine conditions via a marine environment high visibility color standard.
- Conduct field trials to validate high visibility color standard from shore, afloat and aviation assets in various weather, light and sea-state conditions.
- Provide findings to project sponsor and stakeholders for use in lifesaving equipment color evaluations and standards revision, if appropriate.

## Notes

- Engage CG RDC vision research subject matter experts to leverage inhouse expertise, as well as CG Auxiliary for experimentation support.
- Review previous RDC visibility, visual distress signal, and detectability projects for experiment techniques, findings and conclusions.
- Global maritime stakeholders review results, revisit and revise domestic and international policy and regulations, if appropriate.
- U.S. Department of Defense, North Atlantic Treaty Organization, and Cruise Lines Industry Association interest.

Sponsor: CG-ENG

**Stakeholder(s):** CG-BSX, CG-5P, CG-5R, CG-711, CG-731, CG-751, WOPL, NMC, NBSAC, IMO NCSR

**RDC Research Lead:** 

**CG-926 Domain Lead:** 

Mr. Josh Pennington

Ms. Karin Messenger

**Anticipated Outcome/** Recommendations for Standards/Regulations/Policy **Transition:** 







	Project Start: Oct 22		
es	Technical Review	Apr 23	
Timeline / Key Milestones	Review of Industry & Government Standards and Examination of Potential Colors for CG Approved Lifesaving Equipment (Report)	Jul 23	*
2	Research & Define Color Characteristics	Oct 23	
Ke	KDP – Sponsor Concurrence on Color Characteristics	Feb 24	
ne /	Objective Metrics for Color Characteristics of CG Approved Lifesaving Equipment (Report)	Feb 24	*
Jeli	Field Trial Test Plan	Apr 24	
ij	Field Trials Complete	Feb 25	
ct	Data Analysis Complete	Apr 25	
Project	Visibility of Potential Colors for CG Approved Lifesaving Equipment (Report)	Sep 25	*
	Project Completion: Sep 25		

#### **Environment & Waterways (E&W) Branch Support**

#### Mission Need: Maintain competency/knowledge; provide rapid response; and external liaison.

Maintain U.S. Coast Guard (CG) Research and Development Center (RDC) competency and technical knowledge in understanding present and future E&W technology, systems, and regulatory directives/policies, including: environmental protection, pollution detection/response, ballast water standards, marine and navigation safety Improvements, and search and rescue improvements.

- Maintain Branch infrastructure to support RDC portfolio objectives.
- Support E&W Strategic Project Portfolio Alignment and CG DCO/DCMS Research Priorities.
- Provide expert input to CG stakeholders regarding E&W technologies.
- Foster continued relationships with CG sponsors/stakeholders and external U.S. Department of Defense labs, U.S. Department of Homeland Security (DHS) Science and Technology Directorate (S&T), and other government agency/academic partners.
- Provide service academy, Historically Black College & University, and Minority Serving institution students internship opportunities.

Distress Signals Policy Council & Radio Technical Commission for Maritime Services meetings and special committees.

- Interagency Coordinating Committee on Oil Pollution Research (ICCOPR)
- Great Lakes Oil Spill Center of Expertise liaison.
- CG-SAR/CGA leeway drift collaboration.
- National Oceanic & Atmospheric Administration Response Oil Assay Work Group.
- Long Range Autonomous Underwater Vehicle training and familiarity for nonhydrocarbon detection CG missions.

Sponsor: CG-926 Stakeholder(s): CG-5, CG-SAR, CG-MER, CG-ENG,

CG-OES, D9, D11, DHS S&T

RDC Research Lead: CG-926 Domain Lead:

Mr. M. J. Lewandowski Ms. Karin Messenger

Anticipated Outcome/ Various

**Transition:** 

**Objectives** 

Notes



# Project Timeline / Key Milestones

	Project Start: Ongoing	
	Great Lakes Oil Spill National Center of Expertise Coordination Meeting	Oct 22
•	ICCOPR Quarterly Meeting	Dec 22
•	California Office of Spill Prevention and Response Technical Workshop	Apr 23
•	Leeway Drift Study	Jul 23





**Project Completion: Ongoing** 

## Internet Protocol (IP) Video Compression across CG Communication Networks

#### Mission Need: Hardware and software solutions to facilitate real-time video transmission.

- Research available technologies to provide the U.S. Coast Guard (CG) fleet the ability to broadcast real-time video to increase operational capabilities, improve decision making and tactical planning, enhance common operating picture, and provide reliable evidence building for drug interdiction and law enforcement cases.
- Develop recommendations for USCG IT architecture to support sponsor and key stakeholders concerning best means of improving USCG IT architecture to support IP video compression across all CG communications networks.



### lotes

- Research U.S. Navy, Special Forces and U.S. Department of Homeland Security components IP video compression architectures.
- Interview CG Boarding Team (BT)/Law Enforcement Detachment, U.S. Department of Defense, U.S. Department of Justice, U.S. Department of Homeland Security, and BT policy makers to identify functional characteristics in an ideal and an acceptable scenario.

Sponsor: CG-761	Stakeholder(s): CG-25/721/741/751/68/67, C5ISC, TACLETs, CGCYBER, MLE-A, AREAs	
RDC Research Lead: Mr. David Cote	CG-926 Domain Lead: Ms. Holly Wendelin	

**Anticipated Outcome/** Recommendations for Acquisition Milestone Support **Transition:** 

	Project Start: 1 Oct 21	
Project Timeline / Key Milestones	CG Previous/Current Technical Efforts Reviewed	31 Dec 21 ✔
/ Key Mi	Market Research of Video Compression Technology Completed	28 Feb 22 <b>✓</b>
Timeline	Initial Video Compression Functional Characteristics Documented	Aug 22
Project 1	IP Video Compression across CG Communication Networks (Report)	Dec 22

Project Completion: Dec 22





#### **Operational Mobile Technology Architecture**

#### Mission Need: Improve DSF and Cutter boarding team safety, security, and mission efficiency.

- Define protected, standards based mobile architectures to interface with U.S.
   Coast Guard (CG) Maritime and Avionic Systems.
- Phase 1:
  - Document and provide undocumented Deployable Specialized Forces (DSF) and Boarding Team (BT) requirements to sponsors/stakeholders.
  - Deliver best in class ranking of COTS and GOTS tactical mobile technology market research to support fast CG technology transition and integration.
- Phase 2:
  - Validate Market Research data through Limited User Evaluation of best in class tactical mobile technologies.
  - Deliver best in class solution architecture roadmap options to sponsor & stakeholders.
  - Deliver Improved DSF/Cutter BT Efficiency Report to key decision makers to drive CG wide change.
  - Examine use of LiDAR, Hazard Warning, and Biometrics Technology by BT members and how technology is integrated into Tactical Comm's Toolkit.
- otes
- Partner with the Air Force Institute of Technology (AFIT) to leverage systems engineering modeling capability.
- Research U.S. Navy, Special Forces and U.S. Department of Homeland Security (DHS) components tactical mobile communications architectures.
- Interview CG BT/Law Enforcement Detachment, U.S. Department of Defense, U.S. Department of Justice, DHS, and BT policy makers to identify functional characteristics in an ideal and an acceptable scenario.
- Potential collaboration with the Naval Post Graduate School (NPS) Initial Research Estimate Form (IREF) compressed video request.

**RDC Research Lead:** 

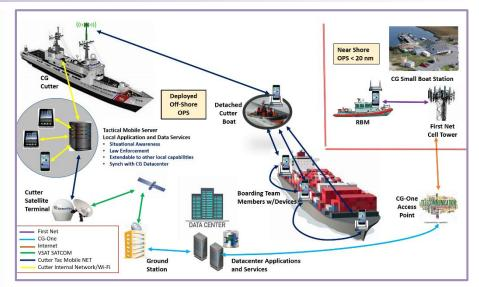
Mr. David Cote

**CG-926 Domain Lead:** 

Ms. Holly Wendelin

Anticipated Outcome/
Transition:

Provide Sponsor/Product Line Tested Prototype and Recommendations for Product Line Tech Insertion



	Project Start: 1 Oct 20		
ones	Interviews w/CG Cutter BTs and Policy Makers Completed	23 Dec 20 √	
est	Tactical Mobile COTS/GOTS Tech Evaluation Completed	31 Mar 21 ✓	
Ĭ Z	Operational Mobile Technology Architecture Market Research (Brief)	18 Aug 21 √	*
Project Timeline / Key Milestones	Selected MANET/LTE Technology Limited User Evaluation Completed	Sep 22	
e '	Tactical Mobile Technology Evaluation (Brief)	Nov 22	*
melii	Tactical Team Enhancement Tools (LiDAR, Hazard Warning, Biometrics, BT Toolkit) Evaluations Completed	Jan 23	
ct Ti	Tactical Team Enhanced Toolkit/Tools Evaluation (Brief)	Mar 23	*
Proje	Improve Deployable Specialized Forces and Cutter Boarding Team Efficiency (Report)	Jul 23	*
	Project Completion: Jul 23		





## Geospatial Cloud Analytics Integration with CG1V for IUU Fishing Detection

Mission Need: Detect, track, and display IUU fishing activity for Maritime Law Enforcement operations.

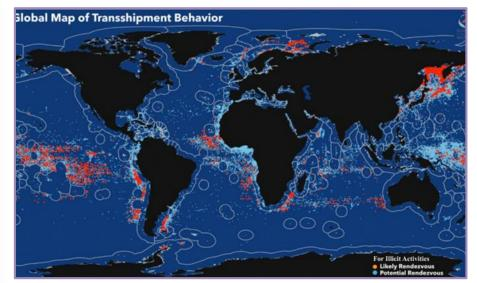
- Determine requirements for Illegal, Unreported and Unregulated (IUU)
   Fishing Activity detection and display.
- Determine existing IUU Fishing detection and display capabilities.
- Identify gaps between IUU Fishing requirements and capabilities.
- Develop mitigation strategies for identified gaps. Include the following areas:
  - Defense Advanced Research Projects Agency (DARPA) Geospatial Cloud Analytics (GCA) platform.
  - Coast Guard One View (CG1V) geographic display.
  - Global Fishing Watch (GFW) solutions.
  - Environmental Services Research Institute (Esri) solutions.

### lotes

- Previous RDC IUU work has been accomplished with GFW. This project will leverage that effort as much as possible.
- Identify key players in the DARPA GCA, CG1V and CG-MLE areas to obtain required subject matter expertise in these areas.
- Possible collaboration with the Intel Coordination Center (ICC) and U.S.
   Coast Guard Maritime Intelligence Fusion Center Pacific (MIFC PAC) and U.S. Guard Maritime Intelligence Fusion Center Atlantic (MIFC LANT).

Sponsor: CG-MLE	Stakeholder(s): CG-2, CG-68, PACAREA, MIFC LANT/PAC, ICC, D14, D17, CGCYBER
RDC Research Lead: Mr. Jack Cline	CG-926 Domain Lead: Ms. Holly Wendelin

Anticipated Outcome/ Recommendations on Tech Availability & Applicability Transition:



	Project Start: 1 Oct 21		
nes	AIS Data Quality/ Analysis Investigation	Aug 22	
esto	IUU Requirements Determined	Dec 22	
Ξ	IUU Fishing Detection Capabilities Assessment Complete	Jan 23	
/ Ke	Geospatial Cloud Analytics Status Update (Brief)	Jan 23	*
ine /	IUU Fishing Activity Capability Gaps Determined	Apr 23	
me	IUU Mitigation Strategies Development Complete	Jun 23	
Project Timeline / Key Milestones	The Use of Geospatial Cloud Analytics and CG1View to Detect and Display IUU Fishing Activity (Brief)	Nov 23	*
Proje	The Use of Geospatial Cloud Analytics and CG1View to Detect and Display IUU Fishing Activity (Report)	Dec 23	*
	Project Completion: Dec 23		





#### **High Latitude Underway Connectivity**

#### Mission Need: Provide network connectivity to Cutters operating at high latitudes.

- Influence the desired minimum connectivity functional characteristics by analyzing previous U.S. Coast Guard (CG) Research and Development Center (RDC) arctic communications and cutter connectivity projects within last 10 years.
- Influence the desired minimum connectivity functional characteristics by analyzing prior U.S. Department of Defense (DoD) High Latitude (Hi-Lat) research projects within last 10 years, including U.S. Navy (USN) and North Atlantic Treaty Organization Combined Joint Operations from the Sea.
- Build and test a Hi-Lat cutter connectivity test bed.
- Deploy a prototype solution and perform a limited user evaluation and report on system capabilities for best in class determination.



### Notes

Objectives

- Leverage RDC Projects 6208 "Arctic Communications Technology Assessments," 8702 "Evaluate Network Accelerator Technology to Improve Cutter Information Technology Performance," and 7759 "Evaluation of Potential CG Use of CubeSats."
- Partner with the U.S. Department of Homeland Security Science and Technology Directorate Office of University Programs; USN Stratospheric Community of Interest; and Command, Control, Communications, Computers, Cyber, and Intelligence Service Center (C5ISC) Deployed Connectivity Section.
- Align with C5ISC SATCOM procurement.
- Link with DoD Lab Sync Arctic Comms effort and International Cooperative Engagement Program for Polar Research.

Sponsor: CG-761	Stakeholder(s): CG-67, CG-68, CG-751, CG-762, LANT/PAC-6, C5ISC, ALC, CGCYBER
RDC Research Lead: Mr. Jon Turban, P.E.	CG-926 Domain Lead: Ms. Holly Wendelin

**Anticipated Outcome/** Provide Sponsor/Product Line Tested Prototype **Transition:** 

# Project Timeline / Key Milestones

Project Start: 1 Oct 20	
Review of Previous Projects and Research Complete	18 Mar 21 √
High Latitude Satellite Systems Market Research Complete	18 Mar 21 ✓
High Latitude Underway Connectivity – Status Update (Brief)	12 Aug 21 ✓ ★
High Latitude Underway Connectivity – Interim Report (Report)	Mar 23 ★
Limited User Evaluation Complete	Mar 24
High Latitude Underway Connectivity (Report)	Mar 24 ★



Project Completion: Mar 24

#### **Extended Reality (XR) Capabilities for Coast Guard Mission Support**

#### Mission Need: Improve efficiency and effectiveness of maintenance and training across the CG.

- Enhance the U.S. Coast Guard's (CG) ability to train personnel and perform maintenance on CG assets by identifying maintenance, training, tools, processes, and procedures used by military and industry that will:
  - Reduce the labor burden of technicians by providing current maintenance information via XR technologies.
  - Increase the availability of assets by improving the efficiency of maintenance and reducing costly errors.
  - Improve the effectiveness of training and reduce the time to train personnel.
- Create a roadmap that will enable the sponsor to generate requirements and successfully implement extended reality capabilities throughout the CG to improve the performance of mission support services.



- Includes partnerships with Naval Sea Systems Command Portsmouth Naval Shipyard, Microsoft Technology Center Boston, and other U.S. Department of Defense components that have successfully adopted XR technologies in their mission support programs.
- Uses agile scrum development and rapid contracting through Defense Logistics Agency's Tailored Logistic Support Program.

Sponsor: FORCECOM	Stakeholder(s): ALC, ATTC, CGA, SFLC, MSC, CG-1B3/41/45/5PC/67/751/761/933, TRACEN Yorktown, MSC
RDC Research Lead:	CG-926 Domain Lead:

Mr. Jack Cline Ms. Holly Wendelin

**Anticipated Outcome/ Transition:** 

Recommendations on Tech Availability & Applicability Recommendations for Tactics, Techniques & Procedures



	Project Start: 30 Nov 17		
Sec	Market Research/Technology Assessment (Brief)	19 Dec 18 ✓	*
Key Mileston	HoloLens 2 Upgrade Completed	3 Sep 20 ✓	
	87' WPB Augmented Reality Maintenance Prototype	18 Sep 19 ✓	
Σ	Aviation Augmented Reality Maintenance Prototype	2 Feb 21 ✓	
Š.	Limited User Evaluation - Surface Community (Brief)	20 Apr 21 ✓	*
	Marine Inspection XR Training Prototype Delivered	31 Jan 22 ✓	
ב ב	Limited User Evaluation - Aviation Community (Brief)	Aug 22	*
me	Limited User Evaluation - Training Community (Brief)	Sep 22	*
Project Timeline /	Limited User Evaluation - Operational Training (Brief)	Oct 23	*
jec	Mission Support XR Roadmap Complete	Nov 23	
Pro	XR Capabilities for CG Mission Support (Report & Brief)	May 24	*
	Project Completion: May 24		





# **Evaluation and Testing of VHF Data Exchange System (VDES) Impacts on the Automatic Identification System (AIS)**

Mission Need: Determine VDES benefits and path to implementation to support CG operations.

- Understand the capabilities and limitations of VDES.
- Identify steps for U.S. Coast Guard (CG) Implementation of VDES.
- Identify steps to shift CG tactical data transmissions from AIS channels to VDES application specific message channels.
- Evaluate VDES capabilities to disseminate various types of Maritime Safety Information (MSI).
- Understand the requirements for CG shore-side management of VDES.
- Assess technical limitations of VDES R-Mode to include reliability and accuracy.
- Assess feasibility of VDES R-Mode implementation in the United States.
- Investigate the ability to use VDES R-Mode to detect position spoofing efforts by bad actors.



- Work closely with the Canadian Coast Guard; Electronics and Information Services, Quebec; U.S. Army Corps of Engineers, Engineer Research & Development Center.
- Leverage prior CG Research and Development Center work completed concerning options and impacts for VDES and AIS.

Sponsor: CG-761	<b>Stakeholder(s):</b> CG-67, CG-68, CG-933, CG-NAV, NAVCEN, C5ISC, CGCYBER
RDC Research Lead: LCDR John Forster	CG-926 Domain Lead: Ms. Holly Wendelin

**Anticipated Outcome/** Recommendations for Standards/Regulations/Policy **Transition:** 



	Project Start: 1 Oct 19		
Timeline / Key Milestones	Technology Roadmap Investigation Complete	30 Sep 20 ✓	<i>,</i>
	Very High Frequency Data Exchange System (VDES) Technology Roadmap (Report)	27 Jan 21 ✓	<b>*</b>
ile	Test Plan-Equipment Integration- Lab Test Complete	5 Mar 21 ✓	<i>'</i>
Σ ·	Phase 1 Field Trials – VDES Evaluation of CG Tactical Data Transmission	1 Oct 21 ✓	<i>'</i>
/ Ke	Sensitive but Unclassified Tactical Information Exchange and Display System Using VDES (Report)	13 Dec 21 ✓	<b>*</b>
line	Phase 2 Field Trials – VDES Evaluation of the Dissemination of MSI	Nov 22	
me	Key Decision Point for Phase 3	Dec 22	
	Disseminating MSI Using VDES Field Trial Summary (Report & Brief)	Mar 23	*
Project	Phase 3 Field Trials – VDES Evaluation of R-Mode	Jun 24	
Pro	VDES Ranging Mode Field Trial Summary (Report & Brief)	Sep 24	*
	Project Completion: Sep 24		





## **Next Generation Distress Communication Capability for Alaska and the Arctic**

#### Mission Need: Effective and modernized distress communications for Alaska and Arctic.

- Evaluate current environmental and geographic challenges of the existing emergency communications system, Rescue 21 (R21) Alaska, in D17.
- Identify potential i911 integration opportunities with commercial Satellite (SAT) phones.
- Develop technology roadmap that can be shared with partners.



## Notes

#### Leverage findings from RDC Project 8503 "Radio Frequency (RF) Communications in a Cloud Environment."

- Leverage partnerships within the U.S. Department of Defense (DoD) and U.S. Department of Homeland Security for alternative distress communications methods (i.e., space, near-space/stratospheric balloon).
- Project will identify possible synergies with the DoD Lab Commander Sync and seek to leverage the Ted Stevens Center for Arctic Security Studies.

Sponsor: CG-761	<b>Stakeholder(s):</b> CG-68, CG-67, CG-741, CG-SAR, C5ISC, CGCYBER, AFRL, Space Force	
RDC Research Lead: LCDR John Forster	CG-926 Domain Lead: Ms. Holly Wendelin	

**Anticipated Outcome/** Recommendations in Tech Availability & Applicability **Transition:** 

#### Project Start: Oct 22 **Key Milestones Analysis of Alternatives (Brief)** Requirements Development for CG Payload Market Research & Partnership Development Cooperative Research and Development Agreement and/or Statement of Work Development Arctic Demonstration of Balloons **Project Timeline** Start CG Roadmap **Alaska and Arctic Next Generation Distress Communication Technology Roadmap (Report)** Balloon/SAT Payload Development and Integration Payload (Balloon/SAT) Demonstration **Next Generation Distress Communication Capability** for Alaska and the Arctic (Report & Brief)

Project Completion: Mar 26



Apr 23

Jun 23

Jun 23

Aug 23

Oct 23

Mar 24

Jun 24

Sep 25

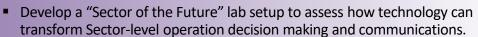
Oct 25

Mar 26

#### IT & Networks (ITNET) Branch Support

#### Mission Need: Maintain competency/knowledge; provide rapid response; and external liaison.

- Build U.S. Coast Guard (CG) Research and Development Center (RDC) competency and technical knowledge/understanding of innovative Information Technology, Networked Systems & Cyber Tools, including: CG mobility, software prototyping, cloud computing, software defined networks, mixed reality, telecommunications, space based systems, and cyber security systems.
- Evaluate efficient information storage, management and knowledge tech.
- Support ITNET Strategic Project Portfolio Alignment and CG DCO/DCMS Research Priorities; Maintain Branch infrastructure to support RDC Portfolio objectives.
- Provide expert input to CG stakeholders regarding ITNET technologies.
- Establish robust relationships with CG sponsors/stakeholders and external U.S.
   DoD labs, U.S. Department of Homeland Security (DHS) Science and Technology
   Directorate (S&T), and other government agency/academic partners.
- Provide service academy, Historically Black College or University, and Minority Serving Institution students internship opportunities.
- Build lean application evaluation platform to provide effective recommendations to Program Managers and Product Line Managers.



- Command, Control, Communications, Computers, Cyber, Intelligence Service Center (C5ISC) Cutter Lab mockup, computer forensics/cyber test bed.
- Support Cutter Connectivity lab development working in conjunction with C5I Branch as well as collaborate with other DoD Lab projects.
- Participate with C5I organizations such as the Radio Technical Commission for Maritime Services (RTCM) and Institute Navigation.

Sponsor: CG-926	Stakeholder(s): CG-2, CG-6, CG-7, C5ISC, CGCYBER, DHS S&T
RDC Research Lead: Mr. Rob Riley	CG-926 Domain Lead: Ms. Holly Wendelin

**Anticipated Outcome/** Various

**Transition:** 

Objectives



Se	_
lestones	
5	
es	
Ξ	-
2	
Key	
Ž	
	_
<u>e</u>	
meline	
ဉ	
ءِ.	
_	_
oject	
je	
0	

Project Start: Ongoing	
Field ISR/APP Voting Application	Oct 22
LiFi Testing Build Out (USCGA)	Nov 23
Hi-Latitude Communications Equipment Testing	Ongoing
AIS 100 watt Radio React CG-68	TBD
LiFi Testing Build Out (USCGA)  Hi-Latitude Communications Equipment Testing	Nov 23 Ongoing





ے

**Project Completion: Ongoing** 

#### **Incorporating Sensor Performance in SAROPS**

#### Mission Need: Time and cost effective methodology to incorporate sensor capabilities in SAROPS.

- Determine sensitivity of the Search and Rescue Optimal Planning System (SAROPS) search metrics to inputs.
- Identify a resource-effective approach to develop the sensor-specific data required for use in SAROPS.
- Create a prototype of this new approach for developing the sensorspecific data.



Leverages RDC's previous work with developing SAROPS sensor inputs.

Sponsor: CG-SAR	Stakeholder(s): LANT/PAC-3, FORCECOM
-----------------	--------------------------------------

RDC Research Lead:

Ms. Grace Python

CG-926 Domain Lead:

Dr. David Wiesenhahn

Anticipated Outcome/
Transition:

Objectives

Notes

Recommendations for Tactics, Techniques & Procedures Recommendations for Cost/Risk Avoidance

Project Timeline / Key Milestones

CG Research & Development Center

**UNCLAS//Internet Release is Authorized** 

Project Start: 2 Oct 17

Completion of Work Under Original Project Scope	13 Mar 19 ✓
Project Re-scoped and Retitled	11 Jul 19 ✓
Required SAROPS Input to Develop Sweep Width (Brief)	15 Dec 19 ✓ ★
Key Decision Point	16 Dec 19 ✓
Sensitivity Analysis & Underlying Assumption Investigation Complete	30 Jun 21 √
Methods to Develop Sensor-Specific Data Research Complete	24 Jan 22 ✓
Incorporating Sensor Performance in SAROPS (Brief)	1 Feb 22 ✓ ★
Process to Predict Sensor Performance for SAROPS Leveraging Physics-Based Models (Brief)	Dec 22 ★
Incorporating Sensor Performance in SAROPS (Report)	Jan 23 ★
Project Completion: Jan 23	



#### **Applications of Robotic Process Automation**

#### Mission Need: Repeatable process automation to enable operational and mission support efficiencies.

- Provide an understanding of the current state of Robotic Process Automation (RPA).
- Identify challenges to acquiring and implementing RPA solutions.
- Investigate specific use-cases of RPA.
- Identify requirements for sustainment of RPA after development.



Identification of RPA Candidate Criteria/Method

# Notes

Objectives

- Leverage existing RDC Project 7401 "Machine Learning Platforms to Improve Coast Guard Tools."
- Coordinate with the Joint Artificial Intelligence Center, CG Finance Center (FINCEN), and the Department of Homeland Security RPA Working Group.
- Potential partnership with Naval Postgraduate School.

Sponsor:	CG-67

Stakeholder(s): CG-62, CG-86, CG-68, CG-761, CG-1B3, CG-82, CG-4, FORCECOM, FINCEN

**RDC Research Lead:** 

Dr. Devon Gunter

CG-926 Domain Lead:

Dr. David Wiesenhahn

**Anticipated Outcome/ Transition:** 

Recommendations for Tactics, Techniques & Procedures Recommendations on Tech Availability & Applicability

**Key Milestones** FINCEN Effort/Progress Research, Literature Review Completed Identification of RPA Prototype Use-case Completed **Project Timeline Applications of Robotic Process Automation (Report)** 

Completed

**Applications of Robotic Process Automation:** 17 May 21 ✓ ★ **Use-case Selection (Brief)** Prototype Development and Evaluation Completed Dec 22

Feb 23

**Project Completion:** Feb 23





20 Jan 21 ✓

29 Jan 21 🗸

30 Apr 21 ✓

## **Condition-Based Maintenance (CBM) for Coast Guard Asset Product Lines**

Mission Need: Targeted CBM for higher asset availability and reduced life cycle costs.

- Implement condition-based and predictive maintenance activities within the surface and aviation communities by researching and documenting significant opportunities for using leading indicators and readily available system information, including the following system characteristics: interfaces, data structure, data analysis, and data display that support a data driven system.
- Develop demonstration case studies using predictive maintenance with U.S. Coast Guard (CG) data to provide recommendations for systems and steps required to accommodate desired functional characteristics of a data driven system.



## Notes

- Partner with the CG Surface Forces Logistics Center (SFLC) and Aviation Logistics Center (ALC) to make recommendations.
- Partner with U.S. Naval Academy (USNA), U.S. Department of Defense Chief Digital and Artificial Intelligence Office (CDAO), U.S. Navy's Naval Air System Command and Naval Sea Systems Command, and U.S. Army Combat Capabilities Development Command Aviation & Missile Center, U.S. Army's Aviation and Missile Research Development and Engineering Center Engineering Directorate Quality Information Systems Branch.

RDC Research Lead:

Ms. Christine Hansen

CG-926 Domain Lead:

Dr. David Wiesenhahn

Anticipated Outcome/
Transition:

Recommendations for Cost/Risk Avoidance

Recommendation on Tech Availability and Applicability

les	I
stones	(
les	I
Ξ	(
Key	1
× /	
<u>e</u>	1
elin	(
imel	[
	ι
ject	[
Pro	(

	Project Start: 1 Apr 19		
	Initial Surface Asset Review and Benchmarking	1 Dec 19 ✓	
	CBM for CG Asset Product Lines (Brief)	14 Feb 20 ✓	*
	Initial Aviation Asset Review and Benchmarking	1 Oct 20 ✓	
	CBM for CG Asset Product Lines: Update Brief (Brief)	7 Oct 21 ✓	*
•	DoD CDAO Predictive Maintenance Representative	1 Jan 22 ✓	
	DoD H-60 Health and Usage Monitoring System Data Translation Started	1 Jun 22 √	
	CBM for CG Asset Product Lines: Update Brief Two (Brief)	Oct 22	*
	DoD H-60 Sensor Data Analytics	Jun 23	
	USNA NSC Sensor Data Analysis	Jun 23	
	DoD C-130 Logistics Data Analysis	Jun 23	
	CBM for CG Asset Product Lines Summary Report (Report)	Aug 23	*
	Project Completion: Aug 23		

# Verify International Maritime Organization (IMO) Polar Code Survival Time Requirement

Mission Need: Improve long-term polar SAR and Mass Rescue Operations contingency planning.

- Use data analysis, and modeling/simulation approaches to investigate the IMO Polar Code survival time; provide recommendations for updates to CG-SAR.
- Estimate expected polar rescue time using past remote rescue operations and changes in polar traffic density.
- Produce a robust data set through mining data sources for remote/polar transits and remote rescue operations for use in mathematical modeling.
- Use the findings to conduct an analysis to evaluate and inform international standards and contingency planning.

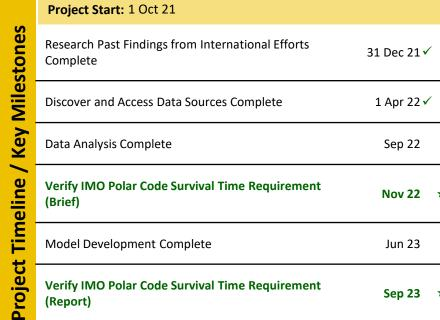


## Notes

- Conduct a consolidated data analysis of Automatic Identification System (AIS) vessel track information as well as past remote rescue operations.
- Explore partnership opportunities with international organizations including Canadian Search and Rescue (SAR), Finnish Border Guard, IMO, University of Washington Polar Science Center, University of the Arctic Consortium, U.S. Geological Survey historic arctic rescue data, Arctic Council, RAND Corporation, Denmark, & Greenland.
- Leverage past and ongoing RDC efforts relating to polar and SAR operations.

Sponsor: CG-SAR	<b>Stakeholder(s):</b> D17, Center for Arctic Study and Policy, CG-ENG, AREAs
RDC Research Lead: Ms. Christine Mahoney	CG-926 Domain Lead: Dr. David Wiesenhahn

**Anticipated Outcome/** Recommendations for Standards/Regulations/Policy **Transition:** 





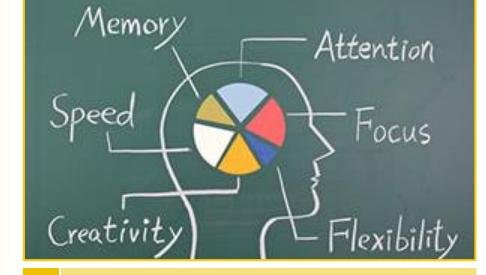


**Project Completion:** Sep 23

#### **Cognitive Training for High-Risk Operators**

#### Mission Need: Improve cognitive skills and decision-making in high-risk operations.

- Research objective measurements that demonstrate the influence of selected cognitive training program(s) on training environment evaluations.
- Develop a research framework for collecting empirical evidence of performance improvement in the training environment.
- Develop understanding of impact cognitive training programs have on trainees' performance.
- Develop recommendations for one or more cognitive training programs for evaluation in an operational setting.



Notes

Objectives

 Potential collaboration with CG Auxiliary, Naval Health Research Center in San Diego, Naval Medical Research Unit Dayton, and Naval Special Warfare Command.

**Sponsor:** CG-721 **Stakeholder(s):** FORCECOM, MLEA, SMTC, CG-1, MSRT/MSSTs, DoD Spe. Ops, NUSTL, LE/DSF Cmty's

RDC Research Lead:
Dr. Jared Peterson

**CG-926 Domain Lead:** 

Dr. David Wiesenhahn

Anticipated Outcome/
Transition:

Recommendations for Tactics, Techniques & Procedures
Recommendation on Tech Availability and Applicability



CG Research & Development Center

**UNCLAS//Internet Release is Authorized** 

Project Start: 30 Nov 20 Researched Objective Measures 31 Mar 21 ✓ **Experimental Design and Cognitive Training Market** 25 Jan 22 √ ★ Research Selection (Brief) **Awarded Contract Training Program** Sep 22 **Pre-Training Assessment Completed** Jan 23 Cognitive Training Programs Completed Mar 23 Post-Training Assessment Completed Mar 23 **Cognitive Training Influence on Cognitive Skills and** Sep 23 **Decision-Making (Report) Project Completion: Sep 23** 

#### Mission Need: Simulation tool to forecast strategic workforce needs and inform HR policy decisions.

- Provide CG-126 (Office of Strategic Workforce Planning and Human Resource Analytics) an efficient approach to make quantitative analysisbased recommendations about Human Resource (HR) policy decisions at a strategic level.
- Explore and/or build a modeling framework and predictive simulation tool that will help analysts examine HR data in a more efficient manner to forecast workforce demands at various points in the future (e.g., 2, 5, 10, or etc. years).
- Develop a framework for a Verification, Validation, and Accreditation approach to address policy/strategy workforce questions for decisionmakers and programs.



### Notes

- Conduct research to support the Ready Workforce 2030 strategy and Commandant's Intent.
- Agent based simulation modeling is a well-known approach in literature, and promising for this instance.
- Explore collaboration with other partner and military agencies who have addressed this problem space.
- Explore collaboration with the U.S. Department of Homeland Security Science and Technology Directorate Office of University Programs.
- Collaborate with CG Academy faculty on model development.

		er(s): CG-5, CG-7, CG-12, CG-13, CG Command, CG-PSC, CGA, CG-PAE
--	--	---

**RDC Research Lead:** Mr. Sam Cheung

CG-926 Domain Lead:

Dr. David Wiesenhahn

**Transition:** 

Anticipated Outcome/ Provide Sponsor/Product Line Tested Prototype Recommendations on Tech Availability & Applicability

# **Key Milestones** Timeline Project

Project Start: Oct 22 Investigate Current Research Efforts and Explore Current Commercial/ Government Off The Shelf (COTS/GOTS) Products that May Advance or Support Dec 22 this Effort's Decision Framework and Simulation Modeling Concept Decide On Whether to Purchase COTS/GOTS, Acquire Dec 22 Contractor Services, and What Resources Are Required Persistent Simulation for the CG Workforce – Key May 23 **Decision Point (KDP) (Brief)** Develop the Framework and Simulation Model In-line Oct 23 with KDP Outcome Test the Framework and Model and Analyze Results Feb 24 Persistent Simulation for the CG Workforce (Report) Jul 24

Project Completion: Jul 24

#### Artificial Intelligence/Machine Learning (AI/ML) for Computer **Imagery and Sensor Data**

Mission Need: Develop, deploy, and sustain artificial intelligence in support of CG missions.

To maintain efficiency and improve mission performance, the CG must capitalize on new sensor data sources and technologies such as artificial intelligence and machine learning. To realize the benefits, the CG must:

- Understand the algorithms, software, platform, and service infrastructures available from Department of Homeland Security (DHS), Department of Defense (DoD), National Geospatial-Intelligence Agency (NGA), and other Federal partners for Artificial Intelligence development, deployment, and sustainment.
- Understand the hardware, network, edge, and cloud computing infrastructures in the CG and from Federal partners for AI deployment and operations to support the "edge to watchstander pipeline."
- Examine how imagery and other sensor data can be used in real time to support operators and in post-analysis to support analysts.



- Track and report on federal partner and commercial AI models and methods in sensor fusion, maritime domain awareness, and pattern of life.
- Track and report on what other DoD, DHS, NGA partners are using and building for their physical and networking AI infrastructure.
- Follow Small Business Innovation Research-Other Agency Technology Solutions, Naval Postgraduate School, U.S. Navy, Joint Artificial Intelligence Center, Air Force Institute of Technology, CT National Guard, National Security Innovation Network, and Intelligence Coordination Center.

Sponsor: CG-2	Stakeholder(s): CG-741, CG-62, CG-MLE, AREAs,
	Districts, CGCYBER

**RDC Research Lead:** CG-926 Domain Lead: LT David Kent Dr. David Wiesenhahn

Anticipated Outcome/ Recommendations on Tech Availability & Applicability **Transition:** 



#### Project Start: 1 Oct 21 **Key Milestones** Understand the Current State of CG Edge Sensors 30 Mar 22 ✓ **Explore Development Platforms** Jul 22 **Understand State of Edge Sensor Networking** Sep 22 AI/ML for Computer Imagery and Sensor Data -Oct 22 **Progress Update 1 (Brief) Identify and Explore Fusion Platforms** Apr 23 Project Timeline / **Explore Deployment Platforms** May 23 AI/ML for Computer Imagery and Sensor Data -Aug 23 **Progress Update 2 (Brief)** Understand How Data are Pipelined to AI Sep 23 Understand and Explore AI to Watchstander Cueing Mar 24 **Explore Sustainment Platform Services** Mar 24 AI/ML for Computer Imagery and Sensor Data (Report) Aug 24 **Project Completion:** Aug 24

#### Modeling, Simulation, & Analysis (MSA) Branch Support

#### Mission Need: Maintain competency/knowledge; provide rapid response; and external liaison.

- Maintain competency and technical knowledge in understanding present and future Operations Research (OR)/Data Analytics (DA) tools and techniques including: modeling & simulation, data analytics, Artificial Intelligence (AI) & Machine Learning (ML), process automation, risk analysis, and human factors.
- Maintain Branch infrastructure to support RDC portfolio objectives.
- Support MSA Strategic Project Portfolio Alignment and CG DCO/DCMS Research Priorities.
- Provide expert input to CG stakeholders regarding use and application of AI/ML and OR/DA technologies and techniques.
- Foster continued relationships with CG sponsors/stakeholders and external Department of Defense labs, Department of Homeland Security (DHS) Science and Technology Directorate (S&T), and other government agency/academic partners.
- Provide service academy, Historically Black Colleges and Universities, and Minority Serving Institutions students internship opportunities.

Notes

Objectives

- Represent CG on Chief Digital and Artificial Intelligence Office (CDAO)
   Service Lab Al Research and Development Subcommittee; CDAO
   Predictive Maintenance Subcommittee; and Tri-Service Lab Commander's Sync Data Analytics Working Group.
- Member of CG-7 Unmanned Systems Integrated Product Team (Al Subcommittee); CG OR/DA Working Group, CG Data Readiness Task Force Advisory Group, CG Modeling & Simulation Advisory Council, and RDC Institutional Review Board.

**Sponsor:** CG-926 **Stakeholder(s):** CG-1/2/6/7/9, CG-5R, CG-5P,

DRTF/OD&A, CG-PAE, DCO-X, DHS S&T

RDC Research Lead:
CDR Daniel Sweigart

**CG-926 Domain Lead:** Dr. David Wiesenhahn

**Anticipated Outcome/** Various

**Transition:** 



	Project Start: Ongoing	
ones	Post-Completion Report Analytics	Sep 22
lilest	Utility Billing Automation RFI	Dec 23
cey IV	Texas State University Blockchain Collaboration	May 23
Project Timeline / Key Milestones	Boon Logic Report	Sep 23
	Joint Capability Technology Demonstration: Wide-Area Autonomous Maritime Target Detect and Classifications Technology Demonstration Support	Sep 23
roject	Natural Language Processing Analysis of Unstructured Search and Rescue Narratives (CGA Partnership)	TBD





**Project Completion: Ongoing** 

#### **Enhanced Rotary Wing Night Vision Goggle (NVG) Searches**

#### Mission Need: Improved NVG/augmented lighting to support SAR and LE missions.

- Deliver decision support information regarding Tactics, Techniques, and Procedures (TTP) opportunities to enhance rotary wing NVG searches for both Search and Rescue (SAR) and Law Enforcement (LE) missions. Research focus will primarily be on augmented lighting sources and their ability to improve existing NVG technologies.
- Investigate mitigation strategies for backlight and ambient light effects for coxswains using NVGs.



Explore collaboration opportunities with Air Force Research Laboratory, Naval Research Laboratory, Army Research Laboratory (Adelphi Laboratory Center) and Army Combat Capabilities Development Command C5ISR Center Night Vision and Electronic Sensors Directorate.

**Sponsor:** CG-SAR **Stakeholder(s):** CG-1B3, CG-711, CG-761, CG-41, ALC, ATC, LANT, PAC, FORCECOM, CG-731, C5ISC

**RDC Research Lead: CG-926 Domain Lead:** Mr. Mike Coleman LT Stephen Thomsen

**Anticipated Outcome/** Recommendations for Tactics, Techniques & Procedures **Transition:** 

	Project Start: 1 Oct 20
Milestones	Commercial/Military Lab Investigated
Aile	Technologies Investigate
Key N	Enhanced Rotary Wing ( Searches (Brief)
Timeline /	Decision Point on Procee
_	Evaluate Coxswain NVG I
Project	Augmented Lighting for Evaluation (Report)

	Commercial/Military Lab NVG & Lighting Advancements Investigated	14 May 21 ✓
) = =	Technologies Investigated	23 Jul 21 √
- \ \ \ \	Enhanced Rotary Wing (RW) Night Vision Goggle (NVG) Searches (Brief)	9 Sep 21 √
<b>\</b>	Decision Point on Proceeding to RW LUE	8 Dec 21 ✓
	Evaluate Coxswain NVG Lighting Mitigation Strategies	Aug 22
	Augmented Lighting for NVG Searches Limited User	Dec 22





Project Completion: Dec 22

#### Counter Unmanned Underwater Vehicle (C-UUV) Technology

Mission Need: Improved detection, tracking, classification, and deterrence of underwater threats.

 Deliver decision support information regarding improved C-UUV capabilities for detection, tracking, classification, and deterring underwater threats by performing and documenting results of Limited User Evaluation for C-UUV capabilities.





Project Start:

Notes

Building on past RDC anti-swimmer work.

Coordinating with U.S. Naval Undersea Warfare Center - Newport, U.S. Naval Information Warfare Center, and U.S. Indo-Pacific Command.

Project Timeline / Key Milestones

P ir D

Please e-mail <u>RDC-Info@uscg.mil</u> for information concerning the Milestones and Deliverable Schedule.

Sponsor: CG-721
Stakeholder(s): CG-45, CG-731, CG-761, AREA-3, CGCYBER

RDC Research Lead:
C-UUV Research Team
C-UUV Research Team

**Anticipated Outcome/** Recommendations on Tech Availability & Applicability **Transition:** 

**Project Completion:** 





30 Jul 21 ✓

30 Jul 21 ✓

20 Nov 21 ✓

Apr 22 ✓

May 22 ✓

30 Jun 22 √ ★

Oct 22

Mar 23

#### Polar Regions Technology Evaluation 2021 - 2022

#### Mission Need: Provide support to relevant research efforts in the Polar Regions.

- Provide support to projects which develop capability improvements in the execution of U.S. Coast Guard (CG) missions in Polar Regions.
- Cultivate joint efforts and interagency cooperation between government sectors and civilian entities.
- Evaluate emerging technologies to enhance CG operations in Polar Regions.

Administration of Figure 1998

Antarctica - House 1998

Antarctica - Ho

Notes

Anticipate partnerships with the Bureau of Safety and Environmental Enforcement, U.S. Department of Homeland Security Office of University Programs, U.S. Department of Defense Labs, U.S. Northern Command, National Labs, Office of Naval Research Science Advisor in Prague for communications capabilities, Naval Research Laboratory, and the National Science Foundation U.S. Antarctic Program (McMurdo Station).

Sponsor: CG-751	Stakeholder(s): CG-5PW, CG-761, PAC-3, LANT-5, D17
RDC Research Lead:	CG-926 Domain Lead:
Ms. Shalane Regan	Ms. Karin Messenger

**Anticipated Outcome/** Recommendations on Tech Availability & Applicability **Transition:** 

	Project Start: 1 Oct 20
nes	Partners/Technologies/Test Plans Identified (FY21)
lesto	FY21 Research Efforts/Partners Solicited
	Tests/Demonstrations Complete (FY21)
Ke	Partners/Technologies/Test Plans Identified (FY22)
lue /	FY22 Research Efforts/Partners Solicited
Project Timeline / Key Milestones	Polar Regions Technology Evaluation FY21 (Application Note)
ect	Tests/Demonstrations Complete (FY22)
y ro	Polar Technology Evaluation FY22 (Application Note)

**Project Completion:** Mar 23



#### **Bromine-Free Water Purification System**

#### Mission Need: Evaluate newer, less hazardous water purification systems.

 Deliver decision support information regarding effective utilization of bromine-free water purification systems for National Security Cutters, Fast Response Cutters (FRC), and Operational Patrol Cutters (OPC).



#### Legislative requirement.

 Collaborating with the U.S. Army Engineer Research and Development Center Construction Engineering Research Laboratory; Naval Surface Warfare Center – Carderock Division, Corona Division, Crane Division, Philadelphia Division; and U.S. Naval Research Laboratory.

<b>Sponsor:</b> Surface Force Logistics Center (SFLC)	Stakeholder(s): CG-45, SFLC-LRE
RDC Research Lead: Ms. D. J. Hastings	CG-926 Domain Lead: LT Stephen Thomsen
Anticipated Outcome/	Later Control Add to Control

**Anticipated Outcome/** Recommendations for Acquisition Milestone Support **Transition:** 



Project Start: 27 Jul 19	
Bromine-Free Water Purification Partners Identified and Pilot Study Started (Phase 1)	
Bromine-Free Water Purification System Pilot Study (Brief) (Phase 1)	9 Jul 20 ✓ ★
Begin CG Compatibility Review of Bromine-Free Systems on FRC and OPC with NSWC Carderock (Phase 2)	8 Sep 21 ✓
Bromine-Free Water Purification System Summary: Phase I (Report)	Sep 22 ★
Bromine-Free Systems Integration Feasibility Study (Phase 2)	Sep 23
Bromine-Free Water Purification System Summary: Phase II (Report)	Dec 23 ★






**Project Completion:** Dec 23

#### **Improve Liftboat Stability Standards**

#### Mission Need: Mitigate stability-related hazards to liftboats/operators.

- Conduct "Non-Ship Shape Vessel Stability Requirements" study.
  - Investigate current CFR, ABS, and CG Liftboat Stability Standards and Regulations.
  - Analyze hull design and construction variations through different stability calculation methods.
  - Investigate potential disparities in wind heeling moments as a results of unrealistic shape factors.
  - Develop mitigation strategies tailored to Liftboat classifications.
- Support classification and regulation revision process as appropriate.



## Notes

- Leverage Sponsor activities to conduct "Non-Ship Shape Vessel Stability Requirements" study.
- Leverage current American Bureau of Shipping guidance for building and classing Liftboats.
- Leverage the National Academies of Sciences, Engineering, and Medicine resources.
- Leverage State Maritime Academies.

Sponsor: CG-ENG	<b>Stakeholder(s):</b> CG-5P/SAR/INV, D7/D8, CGA, CG Outer Continental Shelf National COE, CG Marine Safety Center
RDC Research Lead:	CG-926 Domain Lead:
LT Dean Gilbert	LT Stephen Thomsen

**Anticipated Outcome/** Recommendations for Standards/Regulations/Policy **Transition:** 





#### **Cutter-Based Unmanned Systems (UxS) Integration Analysis**

Mission Need: Integrated UxS across cutter fleet to augment operational capabilities.

- Determine the capacity current and future cutter classes possess to integrate, deploy, and support UxS.
- Characterize general UxS classes for space, weight, power, and personnel requirements.
- Analyze possible cutter/UxS combinations and identify UxS integration considerations tailored for CG assets.
- Identify design efficiencies related to human, mission, system and infrastructure integration.
- Construct notional future scenarios that represent the integration of future design requirements.
- Inform future capability and operational documents.



- UxS integration considers maritime air, surface, and subsurface systems of all scales that can be based onboard a cutter.
- Leverages RDC Project 7820 "Maritime Unmanned System Technology" to highlight capabilities.
- Addresses imperatives highlighted by National Academies of Science UxS study.
- Leverage research by the Naval Post Graduate School, Navy Surface Warfare Centers, and Naval Research Laboratory.

Sponsor: CG-751

Stakeholder(s): CG-7 UxS, CG-731, CG-711, CG-721, CG-771, CG-4, CG-2, CG-93, CG-1B3

**RDC Research Lead:** 

**CG-926 Domain Lead:** 

LCDR Kristopher Thornburg, PhD

Mr. Scott Craig

Anticipated Outcome/ Recommendations for Product Line Tech Insertion **Transition:** 





CG Research & Development Center

UNCLAS//Internet Release is Authorized



	Project Start: Oct 22		
nes	Cutter Capacities and UxS Characterization Library	Jul 23	
esto	Interactive Visualizer Prototype	Nov 23	
Ĕ	Capability-driven Integrated Systems Overview	Feb 24	
(e)	Integration Limitations Review	Mar 24	
e / 1	Mission Integration Workshops	Apr 24	
Timeline / Key Milestones	Cutter-based UxS Integration (Brief)	Jul 24	*
표 프	Future Requirements and Mission Impacts Library	Sep 24	
ect	Futures Workshop	Oct 24	
Project	Cutter-based UxS Integration (Report)	Apr 25	*
	Project Completion: Apr 25		

#### **Engine Combustion Enhancement Technology**

Mission Need: Enhance combustion efficiency to improve engine performance and reduce pollution.

- Query the U.S. Navy (USN) and other organizations to leverage possible solutions for enhancing combustion efficiency in diesel fuel for energy/propulsion.
- Identify quantitative parameters for testing the efficacy of using new fuel additives, and combustion enhancement products.
- Perform field evaluations of available commercial technology with the goal of countering incomplete combustion to improve fuel efficiency, reducing pollution, and reduce maintenance costs.
- Assess cost and benefits for technology based on test results.
- Report results on product performance and provide recommendations.
- Evaluate technologies on engines representative of U.S. Coast Guard (CG) assets.



## Notes

- Partner with the USN Expeditionary Combat Command, Navy Seabees, U.S. Army Combat Capabilities Development Command, Cal Maritime, Federal Laboratory Consortium, DOE National Renewable Energy Laboratory, and NATO Centre for Maritime Research and Experimentation La Spezia.
- Leverage CG Academy research on biocide additives.
- Technologies could also be applicable to gasoline and aviation fuel.
- Possible use of Cooperative Research & Development Agreements (CRADA).
- This project ties into Project Evergreen climate change event.

Sponsor: CG-46	<b>Stakeholder(s):</b> CG-45, Surface Forces Logistics Center, CGA, CG-47D
RDC Research Lead:	CG-926 Domain Lead:
Mr. Derek Meier	LT Stephen Thomsen

Anticipated Outcome/ Transition:

Provide Sponsor/Product Line Tested Prototype Recommendations for Product Line Tech Insertion





**Project Completion:** May 25

# Remote Diagnostic and Monitoring Systems for Technical Support Engineering

Mission Need: Improve shore-side access to cutter engineering data.

- Assess Supervisory Control and Data Acquisition (SCADA) implementation across CG cutter classes.
- Investigate Military/Other Government Agency (OGA)/Commercial vessel
   SCADA data transfer technology maturity & implementation framework.
- Develop and evaluate prototype data transfer system for National Security Cutter, Fast Response Cutter or Keeper Class Tender.
- Deliver decision support information and technology transition report/roadmap.



## Notes

#### Leverage Naval Sea Systems Command and Military Sealift Command for technology framework application.

- Partner with Surface Forces Logistics Center (SFLC) and RDC Project 9204 "Condition Based Maintenance for Coast Guard Asset Product Lines" Project Manager for solution integration with CG systems (e.g., CG-LIMS, ALMIS, etc.).
- Potential collaboration with the Naval Postgraduate School and Johns Hopkins Applied Physics Laboratory.

Sponsor: SFLC	Stakeholder(s): CG-761, CG-751, CG-45, CGCYBER		
RDC Research Lead: Mr. Matthew Lees	CG-926 Domain Lead: LT Stephen Thomsen		
Anticipated Outcome/ Recommendations for Product Line Tech Insertion			

Anticipated Outcome/ Transition:

Recommendations for Product Line Tech Insertion Provide Sponsor/Product Line Tested Prototype

# Project Timeline / Key Milestones

Project Start: Oct 22		
Cutter Surveys and SCADA Assessment	Jan 23	
Military/OGA/Commercial SCADA Data Transfer Technology Benchmarking	Sep 23	
Supervisory Control and Data Acquisition Data Transfer Technology Prototype (Brief)	Sep 23	*
Interagency Reimbursable Work Agreement - SCADA Data Transfer System Prototype	Jun 24	
SCADA Prototype Live	Oct 24	
SCADA Prototype Evaluation Complete	Feb 25	
Remote Diagnostics and Monitoring Systems for Technical Support Engineering (Report)	Jul 25	*
Project Completion: Jul 25		





#### **Polar Regions Technology Evaluation 2023-2025**

#### Mission Need: Innovative capability solutions for enhanced operations in the Polar Regions.

- Provide support to projects which develop capability improvements in the execution of CG missions in Polar Regions.
- Cultivate joint efforts and interagency cooperation between government sectors and civilian entities.
- Evaluate emerging technologies to enhance CG operations in Polar Regions.

Antire Madigator

Falking Priori

Coast sum

Antarctica I brown

Coast sum

Tameria

New Zealand

Antire reading

Antire reading

Antire reading

Notes

Anticipate partnerships with the U.S. Department of Defense Labs, U.S. Northern Command, National Labs, Office of Naval Research Science, International Cooperative Engagement Program for Polar Research and the National Science Foundation U.S. Antarctic Program (McMurdo Station).

D:		
Sponsor: CG-751 St	Stakeholder(s): CG-5PW, CG-761, PAC-3, LANT-5,	

RDC Research Lead: CG-926 Domain Lead: Ms. Shalane Regan Ms. Karin Messenger

**Anticipated Outcome/** Recommendations on Tech Availability & Applicability **Transition:** 

#### **Key Milestones** Polar Regions Technology Evaluation - FY23 Planning Summary (Brief) Operation Deep Freeze (ODF) 23 Tests/Demonstrations Complete Polar Regions Technology Evaluation - FY24 Planning Summary (Brief) **HEALY 2023 Tests/Demonstrations Complete** ODF 24 Tests/Demonstrations Complete (ODF24) Healy Summer Deployment 2023 (Application Note) **Project Timeline** Polar Regions Technology Evaluation - FY25 Planning Summary (Brief) **HEALY 2024 Tests/Demonstrations Complete** ODF 25 Tests/Demonstrations Complete Polar Regions Technology Evaluation Exercise **HEALY 2025 Tests/Demonstrations Complete Mobility Exercise (Application Note)**

Project Completion: Jan 26

Project Start: Oct 23



Oct 22

Mar 23

Oct 23

Nov 23

Mar 24

Jul 24

Oct 24

Nov 24

Mar 25

Sep 25

Nov 25

Jan 26

#### **Surface Branch Support**

#### Mission Need: Maintain competency/knowledge; provide rapid response; and external liaison.

Maintain U.S. Coast Guard (CG) Research and Development Center (RDC) competency and technical knowledge in understanding present and future surface asset technology and systems including: unmanned surface & subsurface systems; boarding team tools; compel compliance; law enforcement; Chemical, Biological, Radiological, Nuclear, and Explosives countermeasures; alternative energy; and polar region capabilities.

- Maintain Branch infrastructure to support RDC portfolio objectives.
- Support Surface Strategic Project Portfolio Alignment and CG DCO/DCMS Research Priorities.
- Provide expert input to CG stakeholders regarding surface technologies.
- Foster continued relationships with CG sponsors/stakeholders and external U.S. Department of Defense labs, U.S. Department of Homeland Security (DHS) Science & Technology Directorate (S&T) and other government agency/academic partners.
- Provide service academy, Historically Black College or University, and Minority Serving Institution students internship opportunities.
- Explore unmanned surface vessel collision avoidance autonomy.
- RDC Arctic/Polar Coordinator and Representative to U.S. Arctic Research Commission.



Sponsor: CG-926

Stakeholder(s): CG-43, CG-45, CG-5PW, CG-721, CG-731, CG-751, CG-7 UxS, CG-932, SFLC, DHS S&T

**RDC Research Lead:** 

LT Stephen Thomsen

Mr. Evan Gross

**Anticipated Outcome/** Various

**Transition:** 

Objectives

Notes







	Project Start: Ongoing	
stones	USV MDA Sensor Integration	Oct 22
Project Timeline / Key Milestones	USV Connectivity Evaluation	Nov 22
ne / Ke	UAS/USV Collaborative Tasking	Jun 23
Timeli	Joint Capability Technology Demonstration Wide-Area Autonomous Maritime Target Detect and Classification Technology Demonstration Support	Sep 23
Project	Collision Avoidance Technology Evaluation	May 24
	Project Completion: Ongoing	

#### Science & Technology Innovation Center (CG-STIC) Tasks

**Purpose:** Establish a collaborative relationship between the U.S. Coast Guard Science & Technology Innovation Center and the Department of Homeland Security (DHS) Science and Technology Directorate (S&T) to share and advance technologies that will be mutually beneficial to both parties.

CG-STIC Funding Type: DHS S&T		RDC Research Lead: LCDR Anderson Ogg CG-926 Doi		nain Lead: Ms. Minh-Thu Phan	
STIC Note Title		Objective		Office Supported	Due/ Delivery Date
Remotely-Operated Brush Cutter		Aids to Navigation mission execution and reduce injuries and from poison ivy and snake bites.	and crew	D-8	Oct 22
Noise Attenuation	Validate	efficacy of hearing protection solutions.		CG 11, HSWL	Jan 23
Marking of Adrift/Abandoned Vessels	Evaluate	unambiguous marking to avoid duplicate launches on san	ne vessel.	D-13 SAR	Jan 23
Vessel Monitoring with RFID		io Frequency Identification (RFID) technology to assist with nts, tracking, and access control.	vessel	СОТР	Jan 23
Safety of Burning Vessels at Sea	Investigo	ate inherently safe options for at sea burning.		CG-721	Jan 23
ALC Software Storage System	Special u	use IT for temporarily storing hard drives while software is a	refreshed.	ALC	Jan 23
After Action Report Modernization	Potentia	l solution to automated report extraction.		CG-MER	Jan 23
Boat Crew Communications System Improvement	Improve	d Boat Crew Communications System for more effective co	ommunications.	SBPL	Mar 23
Trillium Ball		e sensors to support data generation and imagining for Law rch and Rescue missions.	v Enforcement	CG-711	Apr 23
Space Accountability	limited t	ate the use of various technologies for various missions incl o): boarding team space accountability; Civil Engineering L assessment; and characterizing wind gradients for wind tu	Jnit (CEU)	CG-721, CEUs, CG-4	Apr 23

For more information, call (860) 271-2600 or e-mail RDC-Info@uscg.mil.



Notes

Mission Need: Increase unity, share knowledge, build innovation culture, and transition technology.

- Maintain U.S. Coast Guard (CG) Research and Development Center (RDC) competency and technical knowledge in understanding present and future technology to support CG mission execution.
- Maintain a collaborative relationship between the CG's Research, Development, Test and Evaluation Program Office and the U.S. Department of Homeland Security (DHS) Science & Technology Directorate (S&T) along with Department of Defense, Department of Energy, and the Federal Laboratory Consortium to share and advance technologies that will be mutually beneficial to both parties.
- Provide Tactics, Techniques and Procedures for use in development of requirements for new technology evaluations and transitions.
- Maintain Branch infrastructure to support RDC portfolio objectives.
- Support Strategic Project Portfolio and CG DCO/DCMS Research Priorities.
- Provide expert input to CG stakeholders regarding advanced technologies.
- Provide service academy, Historically Black College or University, and Minority Serving Institution students internship opportunities.

- Align with DHS S&T Integrated Project Team gaps and CG Idea Submission
- Man Portable Doppler Radar, SAR Hawk).

	Review input.
٠	Support RDC tasks as requested (WCC Sonar, ISR Buoy Prototype for MDA

Sponsor: CG-926	Stakeholder(s): DHS S&T, Various
-----------------	----------------------------------

**RDC Research Lead:** CG-926 Domain Lead: Mr. Timothy Hughes Ms. Minh-Thu Phan

**Anticipated Outcome/** Various

**Transition:** Provide Sponsor/Product Line Tested Prototype



	Project Start: Ongoing	
estones	WCC Sonar Test/Evaluation	Nov 22
Key Mil	ISR Buoy for MDA	Apr 23
Project Timeline / Key Milestones	Joint Capability Technology Demonstration Wide-Area Autonomous Maritime Target Detect and Classification Technology Demonstration Support	Sep 23
Project	FY23 Support	Sep 23
	Project Completion: Ongoing	



